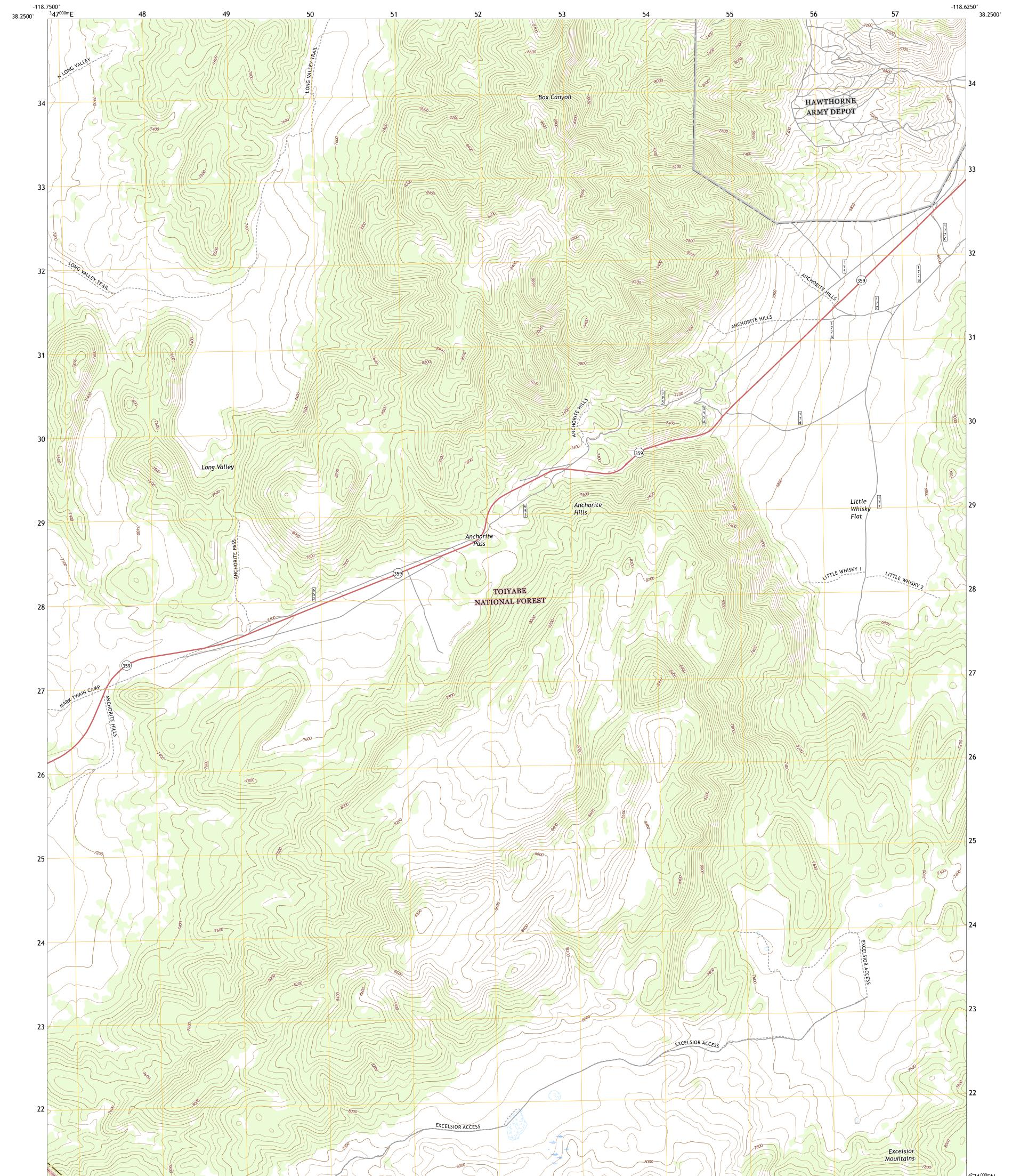


## U.S. DEPARTMENT OF THE INTERIOR U.S. GEOLOGICAL SURVEY



PORTEST STRAKE


ANCHORITE HILLS QUADRANGLE NEVADA - CALIFORNIA 7.5-MINUTE SERIES

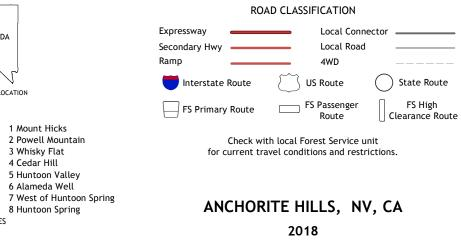




**Produced by the United States Geological Survey** North American Datum of 1983 (NAD83) World Geodetic System of 1984 (WGS84). Projection and 1 000-meter grid:Universal Transverse Mercator, Zone 11S This map is not a legal document. Boundaries may be generalized for this map scale. Private lands within government reservations may not be shown. Obtain permission before entering private lands.

Imagery	NAIP, June 2015 - October 2016
Roads	U.S. Census Bureau, 2018
Roads within US Forest Service	LandsFSTopo Data
w	h limited Forest Service updates, 2018
Names	GNIS, 1980
HydrographyNa	ional Hydrography Dataset, 2002 - 2014
Contours	National Elevation Dataset, 2001
BoundariesMultiple sources	see metadata file 2016 - 2017
Public Land Survey System	BLM, 2018
WetlandsFWS National	Wetlands Inventory 1980 - 2013





## NSN. 7643016384490 NGA REF NO. US GSX24K960