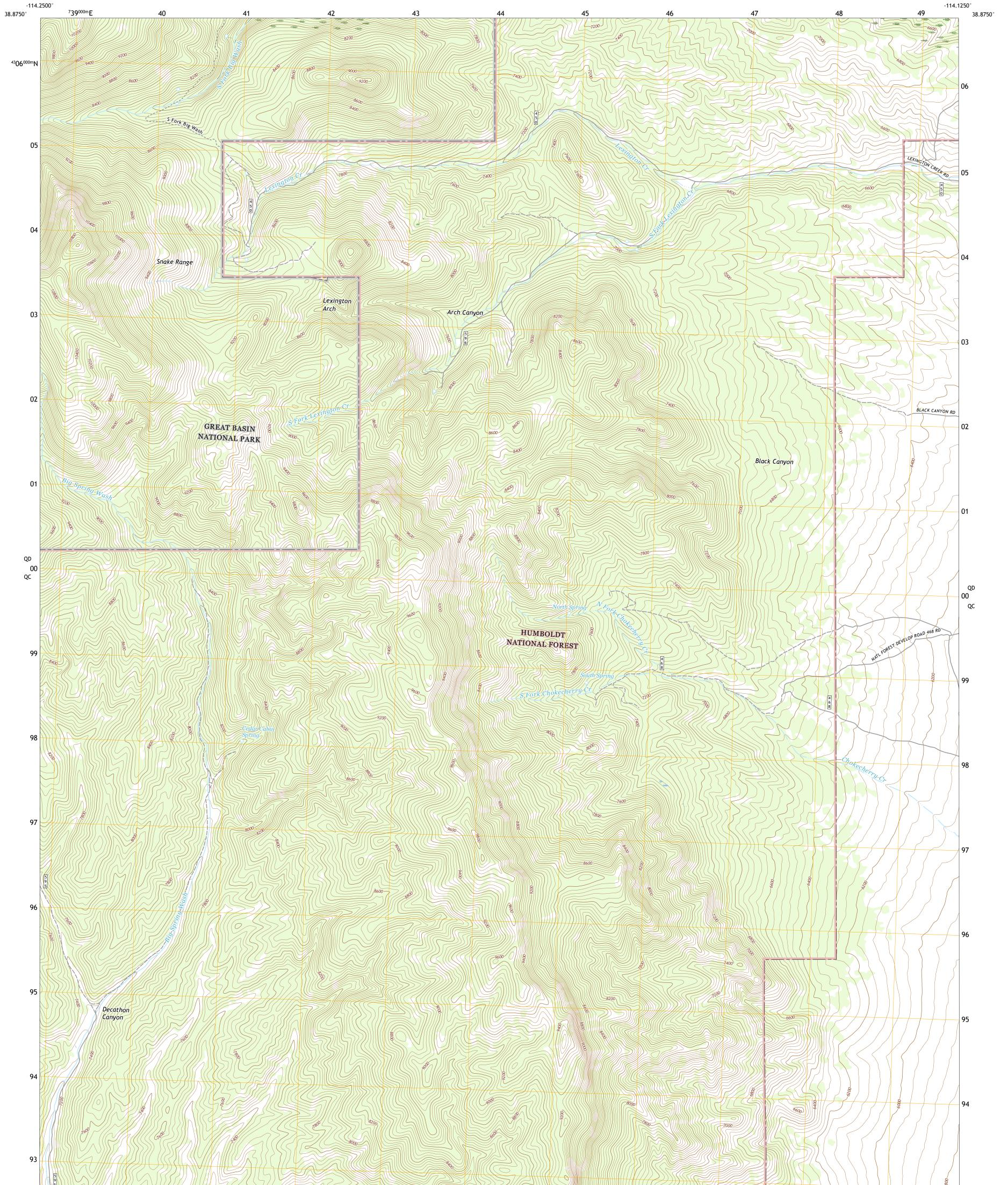






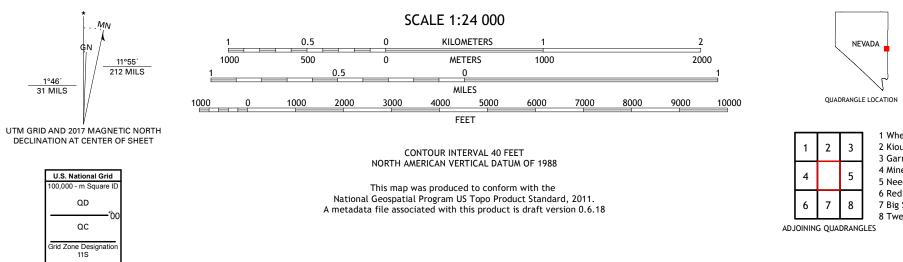
ARCH CANYON QUADRANGLE NEVADA - WHITE PINE COUNTY 7.5-MINUTE SERIES

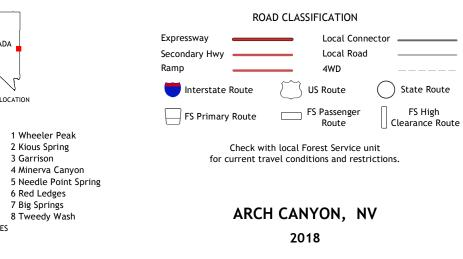




Produced by the United States Geological Survey North American Datum of 1983 (NAD83) World Geodetic System of 1984 (WGS84). Projection and 1 000-meter grid:Universal Transverse Mercator, Zone 11S This map is not a legal document. Boundaries may be generalized for this map scale. Private lands within government reservations may not be shown. Obtain permission before entering private lands.

magery	NAIP, June 2015 - September 2015
Roads	U.S. Census Bureau, 2018
Roads within US Forest Service	LandsFSTopo Data
w	ith limited Forest Service updates, 2018
Names	GNIS, 1980 - 2017
HydrographyNatio	onal Hydrography Dataset, 2003 - 2011
Contours	National Elevation Dataset, 2001 - 2005
BoundariesMultiple sources	; see metadata file 2015
Public Land Survey System	BLM, 2018
Notlanda EWC National	Wetlands Inventory 1980 - 2013





NSN. 7 6 4 3 0 1 6 3 8 4 5 0 0 NGA REF NO. US GSX24 K 1 3 4 1