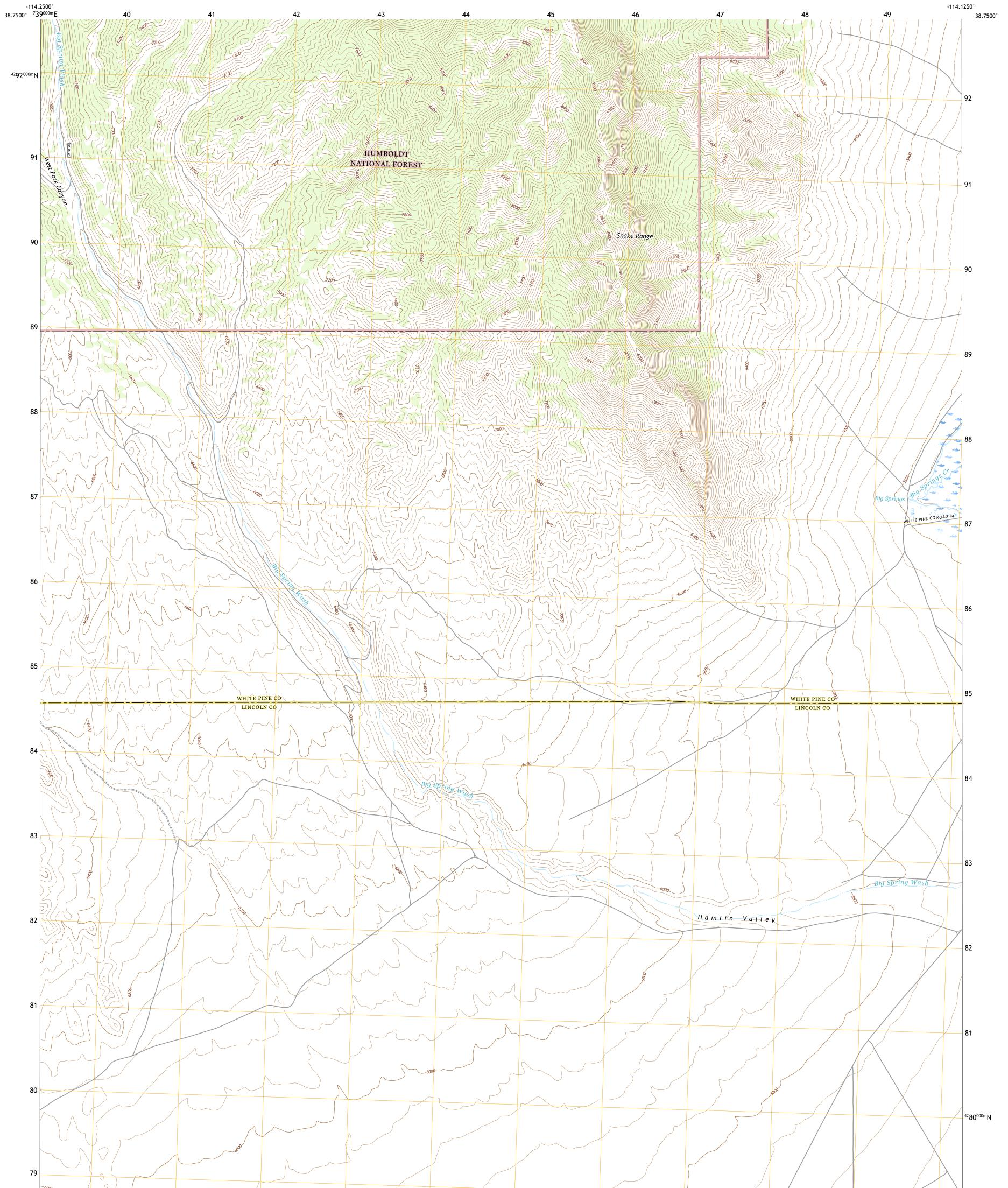



The National Map US Topo

DUEST STATE

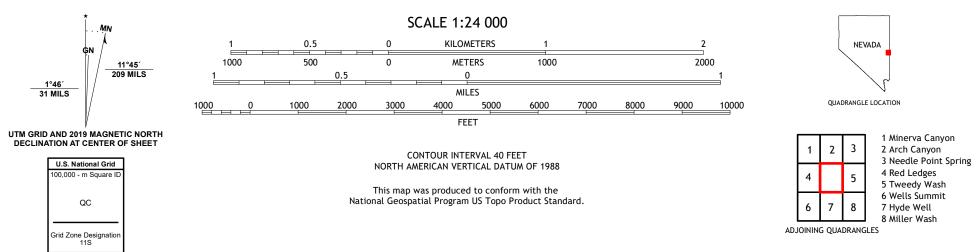
BIG SPRINGS QUADRANGLE NEVADA 7.5-MINUTE SERIES



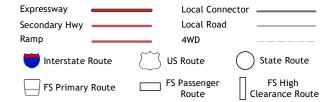


Produced by the United States Geological Survey North American Datum of 1983 (NAD83) World Geodetic System of 1984 (WGS84). Projection and 1 000-meter grid:Universal Transverse Mercator, Zone 11S This map is not a legal document. Boundaries may be generalized for this map scale. Private lands within government reservations may not be shown. Obtain permission before entering private lands.

Imagery......NAIP, June 2017 - November 2017 Roads.....U.S. Census Bureau, 2018 - 2018 Roads within US Forest Service Lands.......FSTopo Data with limited Forest Service updates, 2018 - 2018 Names......GNIS, 1980 - 2020 Hydrography.....National Hydrography Dataset, 2003 - 2021 Contours.....Multiple sources; see metadata file 2017 - 2021 Public Land Survey System......BLM, 2020 Wetlands.....FWS National Wetlands Inventory 1981 - 2013



ROAD CLASSIFICATION



Check with local Forest Service unit for current travel conditions and restrictions.



