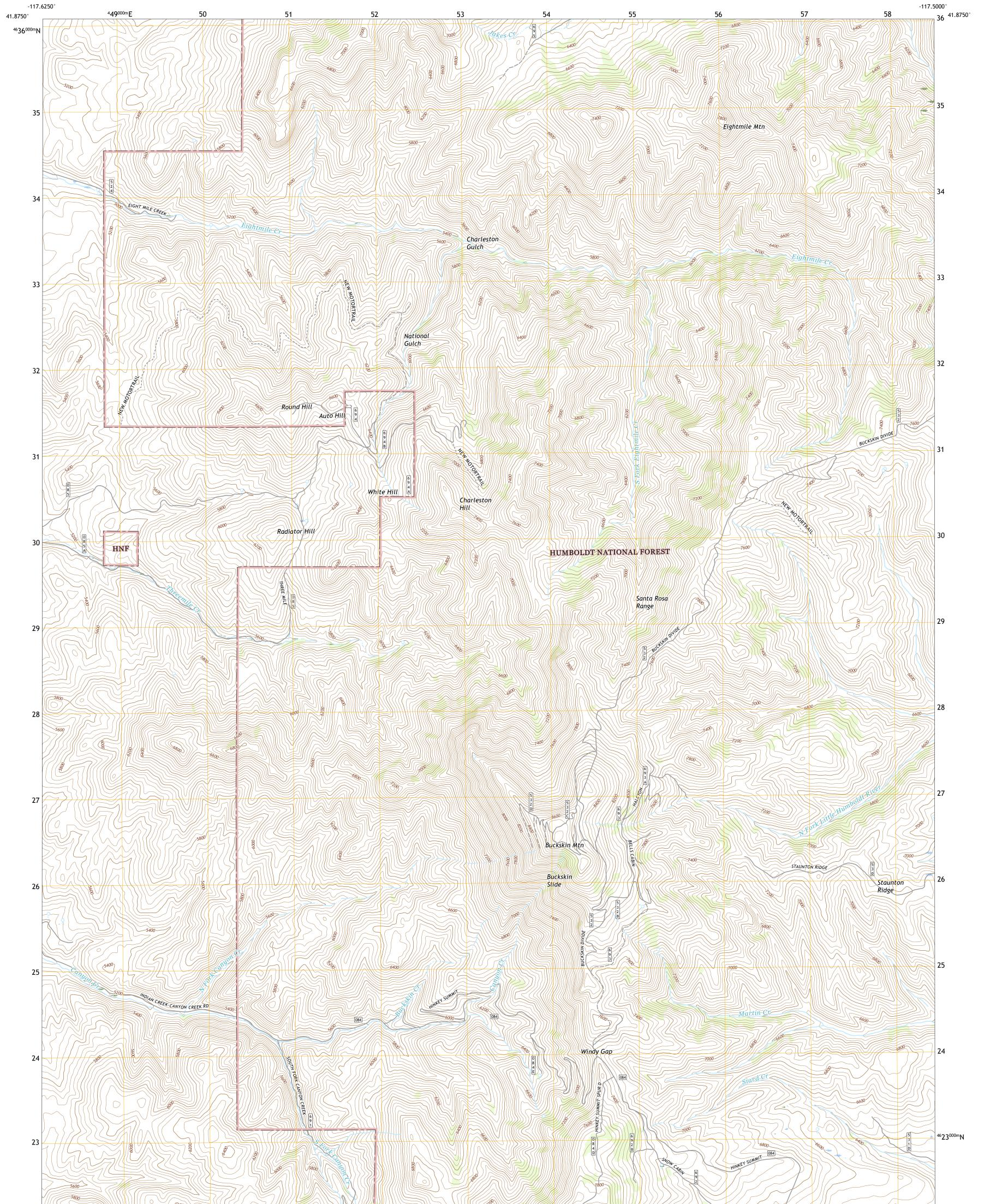







BUCKSKIN MOUNTAIN QUADRANGLE NEVADA - HUMBOLDT COUNTY 7.5-MINUTE SERIES

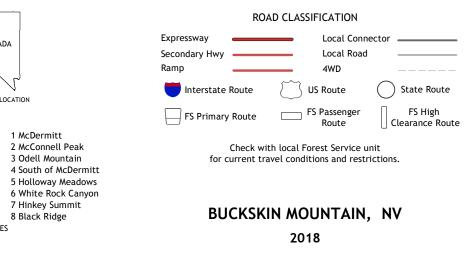




Produced by the United States Geological Survey North American Datum of 1983 (NAD83) World Geodetic System of 1984 (WGS84). Projection and 1 000-meter grid:Universal Transverse Mercator, Zone 11T This map is not a legal document. Boundaries may be generalized for this map scale. Private lands within government reservations may not be shown. Obtain permission before entering private lands.

Imagery	NAIP, June 2015 - September 2015
Roads	U.S. Census Bureau, 2018
Roads within US Forest Service	LandsFSTopo Data
wi	h limited Forest Service updates, 2018
Names	GNIS, 1980
HydrographyNatio	al Hydrography Dataset, 2004 - 2011
Contours	.National Elevation Dataset, 1999 - 2001
BoundariesMultiple sources;	see metadata file 2016 - 2017
Public Land Survey System	BLM, 2018
WetlandsFWS National	etlands Inventory 1980 - 2015/





NSN. 7 6 4 3 0 1 6 3 8 4 6 8 2 NGA REF NO. US GSX24 K 59 6 9