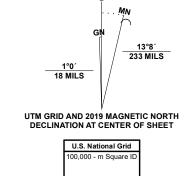




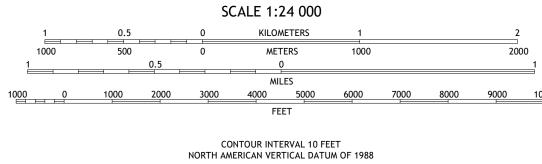
Secondary Hwy -

Interstate Route

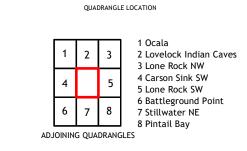


LE

Grid Zone Designatio 11S



This map was produced to conform with the National Geospatial Program US Topo Product Standard.



Local Connector ———

State Route

Local Road

4WD

US Route