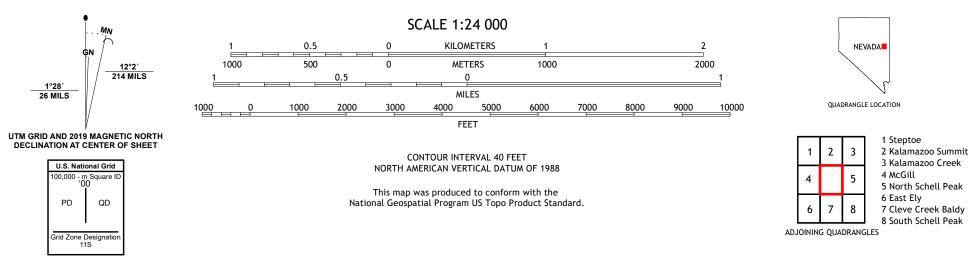


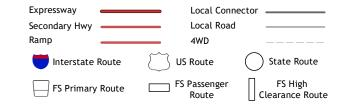


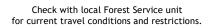
Produced by the United States Geological Survey North American Datum of 1983 (NAD83) World Geodetic System of 1984 (WGS84). Projection and 1 000-meter grid:Universal Transverse Mercator, Zone 11S This map is not a legal document. Boundaries may be generalized for this map scale. Private lands within government reservations may not be shown. Obtain permission before entering private lands.

Imagery.NAIP, June 2017 - November 2017Roads.U.S. Census Bureau, 2018 - 2018Roads within US Forest Service Lands.FSTopo Datawith limited Forest Service updates, 2018Names.GNIS, 1980 - 2020Hydrography.National Hydrography Dataset, 2004 - 2020Contours.National Elevation Dataset, 2004Boundaries.Multiple sources; see metadata file 2017 - 2021Public Land Survey System.BLM, 2020Wetlands.FWS National Wetlands Inventory 2013 - 2015



ROAD CLASSIFICATION





DUCK CREEK VALLEY, NV

2021