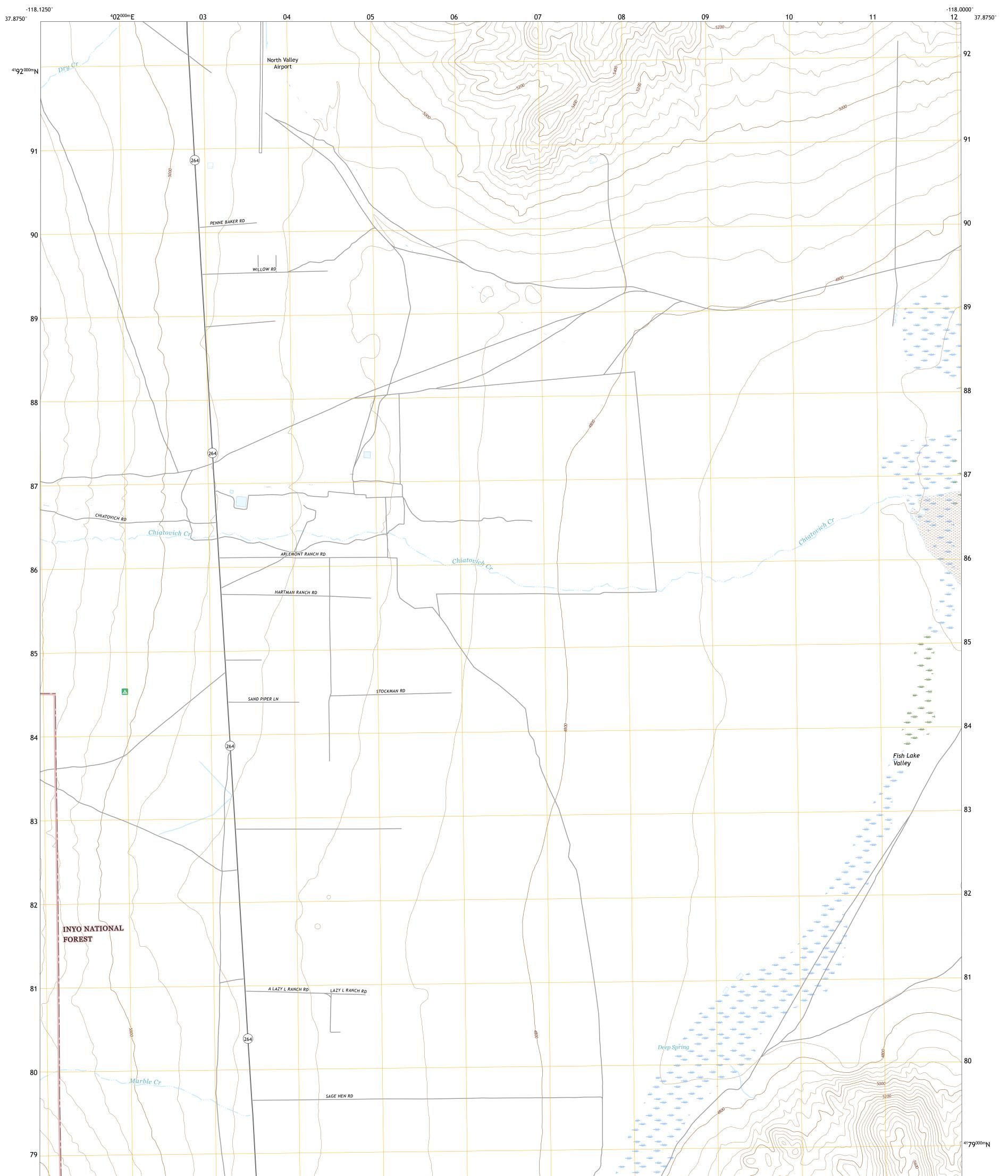


U.S. DEPARTMENT OF THE INTERIOR U.S. GEOLOGICAL SURVEY






EAST OF DAVIS MOUNTAIN QUADRANGLE NEVADA - ESMERALDA COUNTY 7.5-MINUTE SERIES

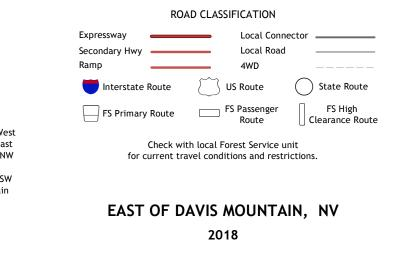




Produced by the United States Geological Survey North American Datum of 1983 (NAD83) World Geodetic System of 1984 (WGS84). Projection and 1 000-meter grid:Universal Transverse Mercator, Zone 11S This map is not a legal document. Boundaries may be generalized for this map scale. Private lands within government reservations may not be shown. Obtain permission before entering private lands.

Imagery	NAIP, May 2015 - September 2015
Roads	
Roads within US Forest Service	LandsFSTopo Data
wit	n limited Forest Service updates, 2014
Names	GNIS, 1991
HydrographyNatio	nal Hydrography Dataset, 2002 - 2011
Contours	National Elevation Dataset, 2001 - 2003
BoundariesMultiple sources;	see metadata file 2016 - 2017
Public Land Survey System	BLM, 2018
WetlandsFWS National	Vetlands Inventory 1980 - 2013





NSN. 7643016384976