


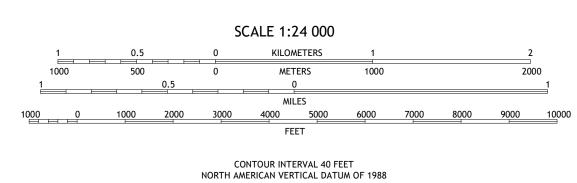
40.1250°

-114.2500°

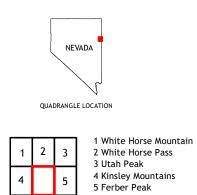


QE

Grid Zone Designation



This map was produced to conform with the National Geospatial Program US Topo Product Standard.



ADJOINING QUADRANGLES

6 Chin Creek Reservoir

7 Ayarbe Spring 8 Ferber Peak SE



-114.1250° 40.1250°

