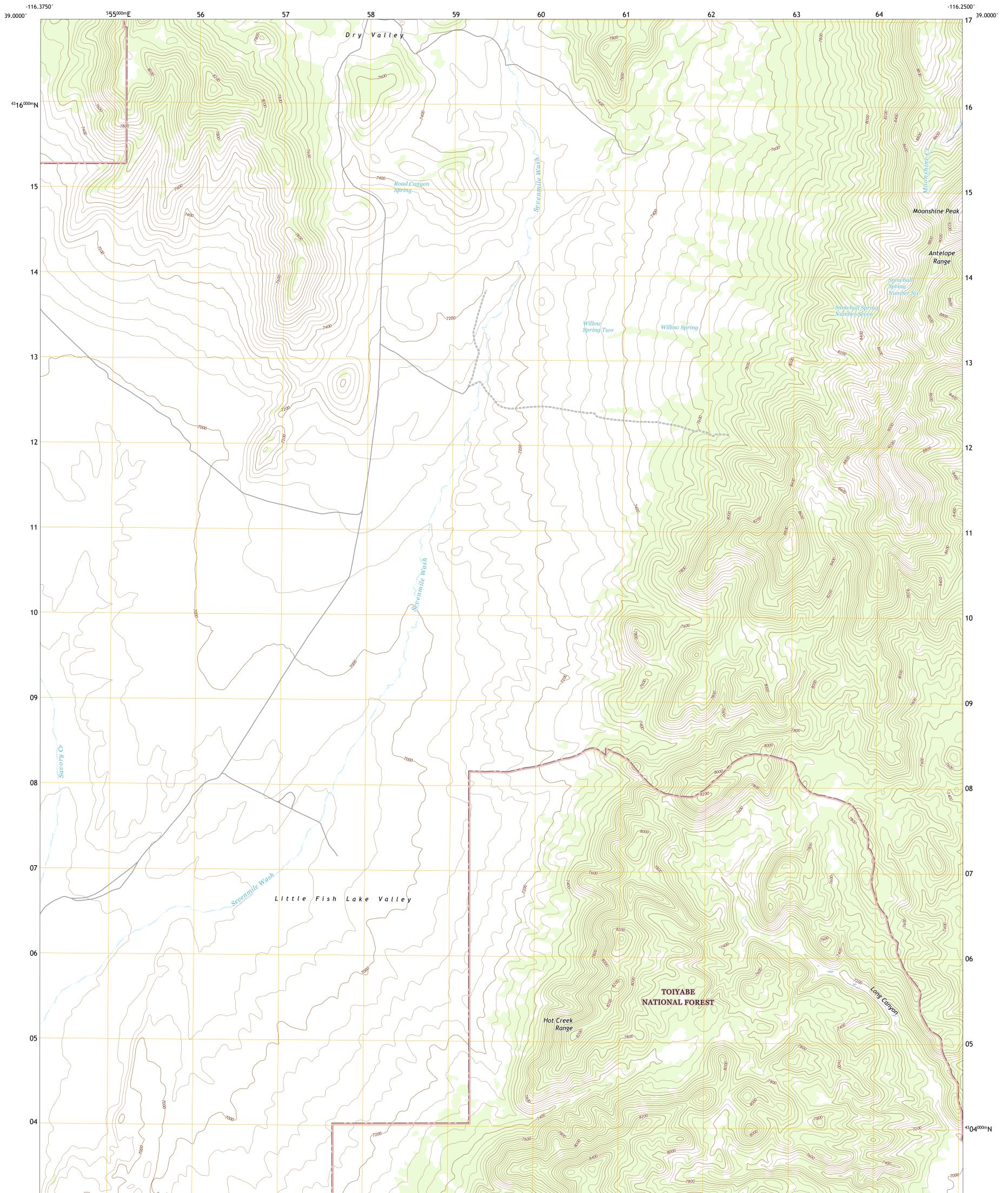


U.S. DEPARTMENT OF THE INTERIOR U.S. GEOLOGICAL SURVEY



PORTST SEPARCE

FISH SPRINGS NE QUADRANGLE NEVADA - NYE COUNTY 7.5-MINUTE SERIES





Produced by the United States Geological Survey North American Datum of 1983 (NAD83) World Geodetic System of 1984 (WGS84). Projection and 1 000-meter grid:Universal Transverse Mercator, Zone 11S This map is not a legal document. Boundaries may be generalized for this map scale. Private lands within government reservations may not be shown. Obtain permission before entering private lands.

 Imagery.
 NAIP, June 2017 - November 2017

 Roads.
 U.S. Census Bureau, 2016 - 2018

 Roads within US Forest Service Lands.
 FSTopo Data

 with limited Forest Service updates, Not Available

 Names.
 GNIS, 1980 - 2021

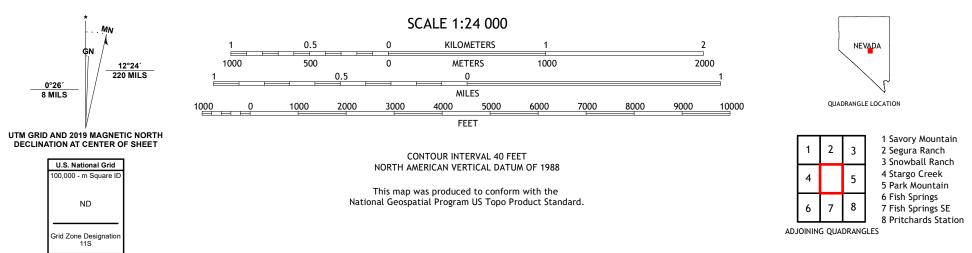
 Hydrography.
 National Hydrography Dataset, 2006 - 2020

 Contours.
 National Elevation Dataset, 2001

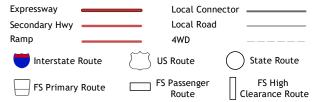
 Boundaries.
 Multiple sources; see metadata file 2017 - 2021

 Public Land Survey System.
 BLM, 2020

 Wetlands.
 FWS National Wetlands Inventory 1980 - 2015



ROAD CLASSIFICATION



Check with local Forest Service unit for current travel conditions and restrictions.



NSN. 7643016385038 NGA REF NO. USG S X 24 K 15349