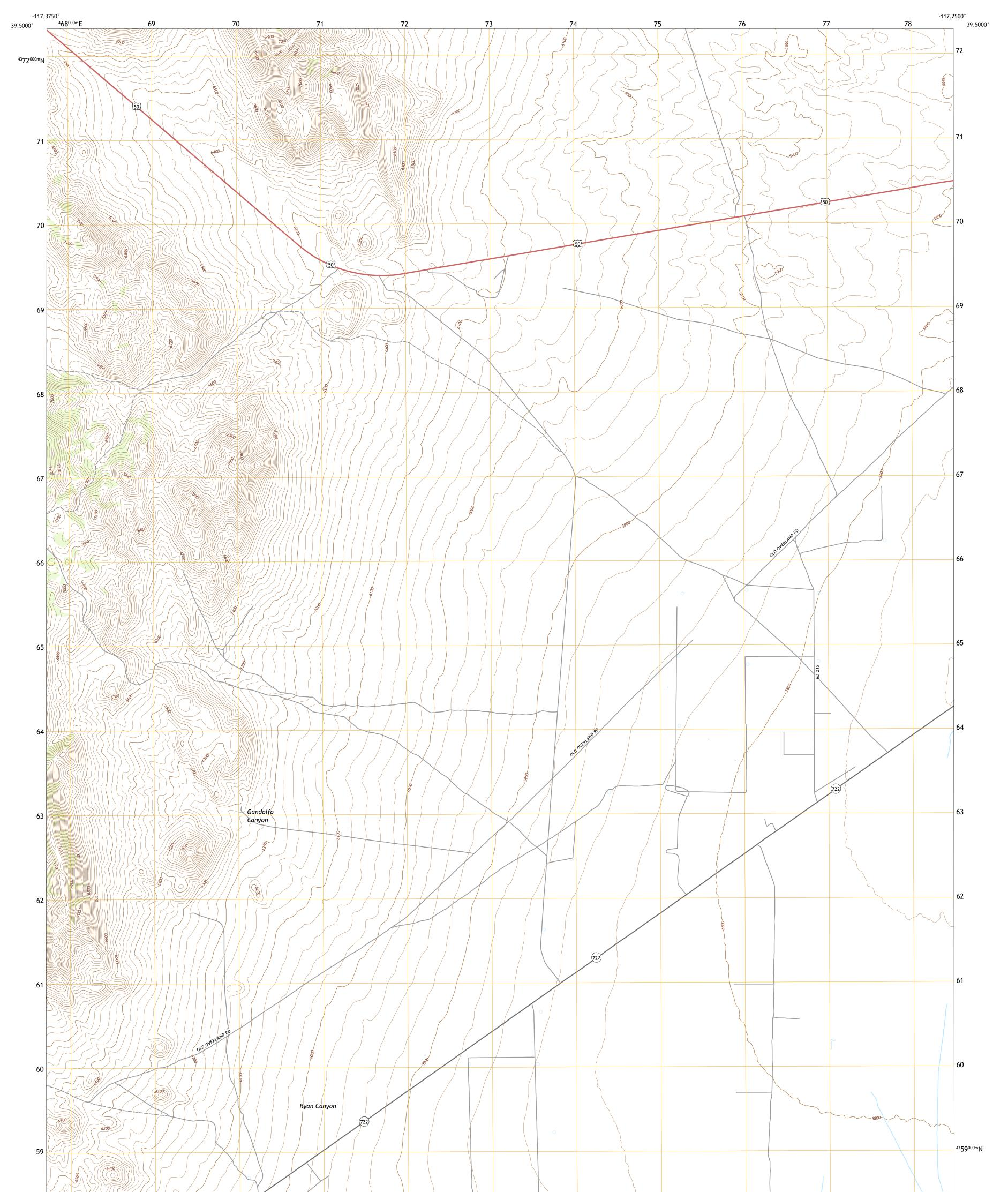
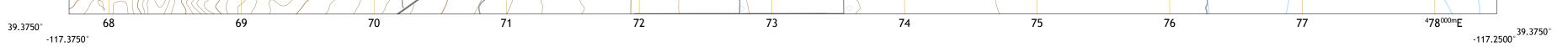


## U.S. DEPARTMENT OF THE INTERIOR U.S. GEOLOGICAL SURVEY



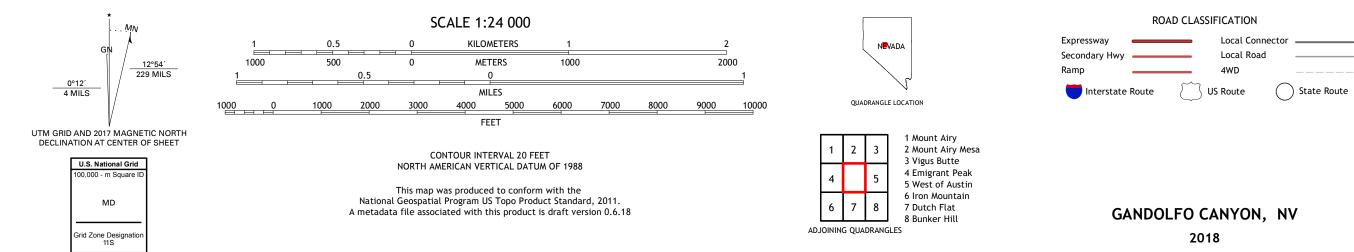
GANDOLFO CANYON QUADRANGLE NEVADA - LANDER COUNTY 7.5-MINUTE SERIES





Produced by the United States Geological Survey North American Datum of 1983 (NAD83) World Geodetic System of 1984 (WGS84). Projection and 1 000-meter grid:Universal Transverse Mercator, Zone 11S This map is not a legal document. Boundaries may be generalized for this map scale. Private lands within government reservations may not be shown. Obtain permission before entering private lands.

Imagery..... Roads...... Names..... ......NAIP, July 2015 - September 2015 U.S. Census Bureau, 2018 .....GNIS, Not Available 



## NSN. 7643016385079 NGA REF NO. US GS X 24 K 16748

\_\_\_\_