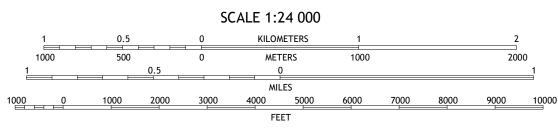


РВ

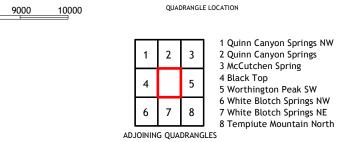
NB

Grid Zone Designation




CONTOUR INTERVAL 20 FEET NORTH AMERICAN VERTICAL DATUM OF 1988

This map was produced to conform with the National Geospatial Program US Topo Product Standard, 2011. A metadata file associated with this product is draft version 0.6.18



NEVADA



Secondary Hwy

2018

US Route

ROAD CLASSIFICATION

Local Road

State Route

4WD