




Produced by the United States Geological Survey

generalized for this map scale. Private lands within government reservations may not be shown. Obtain permission before

North American Datum of 1983 (NAD83) World Geodetic System of 1984 (WGS84). Projection and 1 000-meter grid:Universal Transverse Mercator, Zone 11S

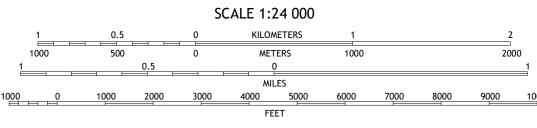
This map is not a legal document. Boundaries may be

entering private lands.



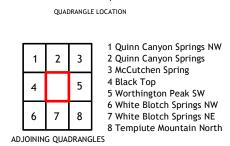
NB

Grid Zone Designation



CONTOUR INTERVAL 20 FEET NORTH AMERICAN VERTICAL DATUM OF 1988

This map was produced to conform with the National Geospatial Program US Topo Product Standard.



NEVADA

Secondary Hwy

ROAD CLASSIFICATION

US Route

Local Connector —

State Route

Local Road

4WD