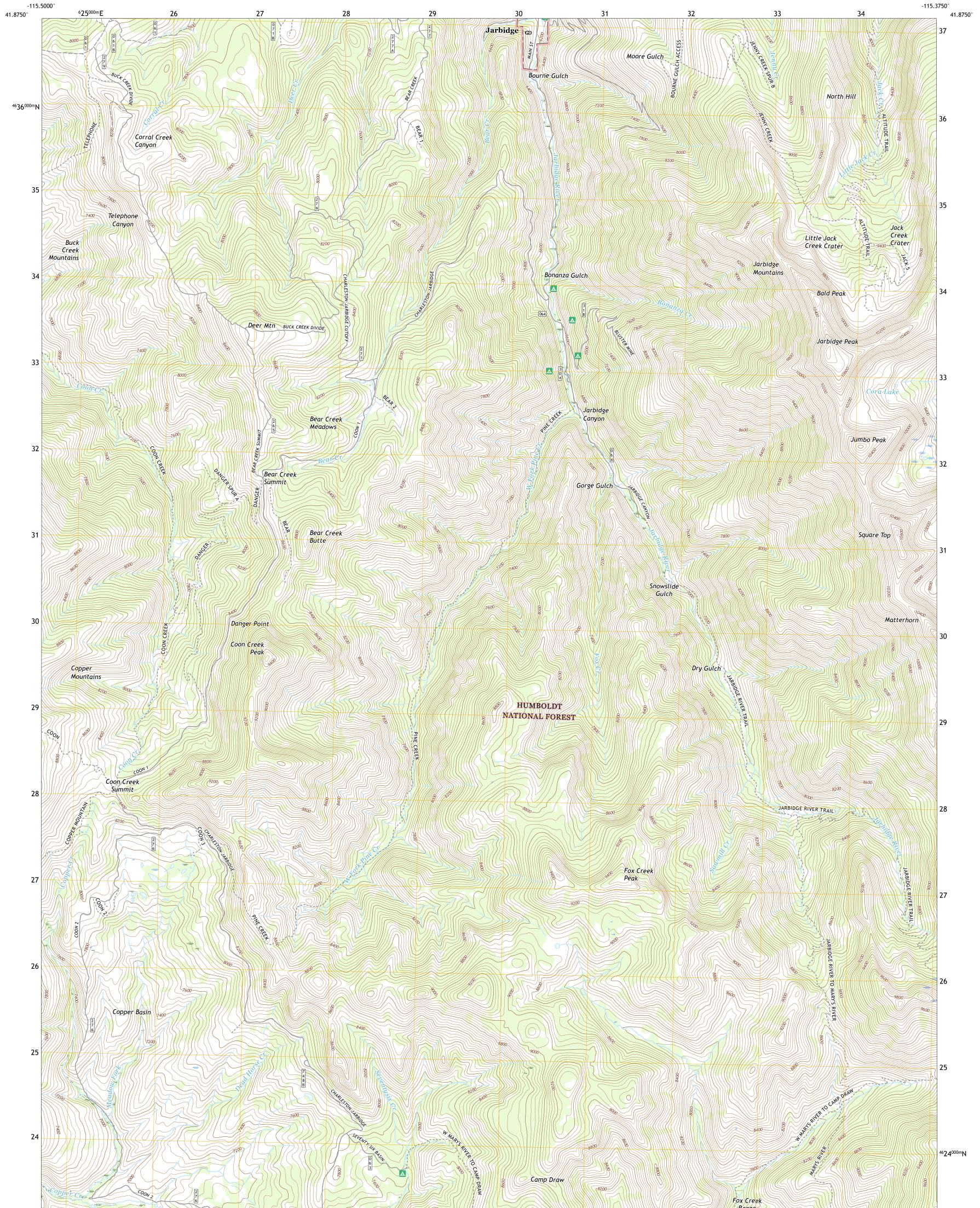
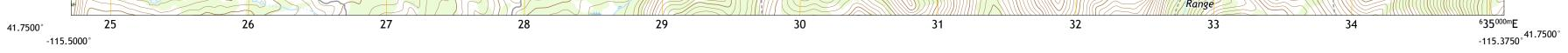




UTS STRIKE

JARBIDGE SOUTH QUADRANGLE NEVADA - ELKO COUNTY 7.5-MINUTE SERIES





Produced by the United States Geological Survey North American Datum of 1983 (NAD83) World Geodetic System of 1984 (WGS84). Projection and 1 000-meter grid:Universal Transverse Mercator, Zone 11T This map is not a legal document. Boundaries may be generalized for this map scale. Private lands within government reservations may not be shown. Obtain permission before entering private lands.

.....NAIP, July 2015 - September 2015 Imagery... Roads.....

 Imagery
 NAIP, July 2015 - September 2015

 Roads
 U.S. Census Bureau, 2018

 Roads within US Forest Service Lands
 FSTopo Data

 with limited Forest Service updates, 2018

 Names
 GNIS, 1980 - 1991

 Hydrography
 Dataset, 2004 - 2017

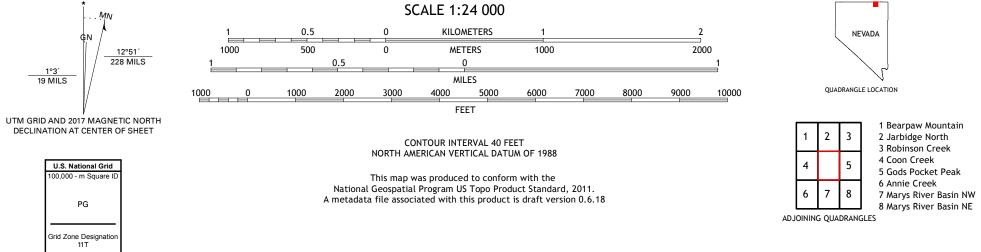
 Contours
 National Hydrography Dataset, 2004 - 2002

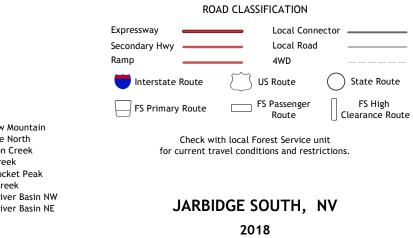
 Boundaries
 Multiple sources; see metadata file 2015

 Public Land Survey System
 BLM, 2018

 Wetlands
 FWS National Wetlands Inventory 1980 - 2015

 1°3′ 19 MILS





NSN. 7643016385311