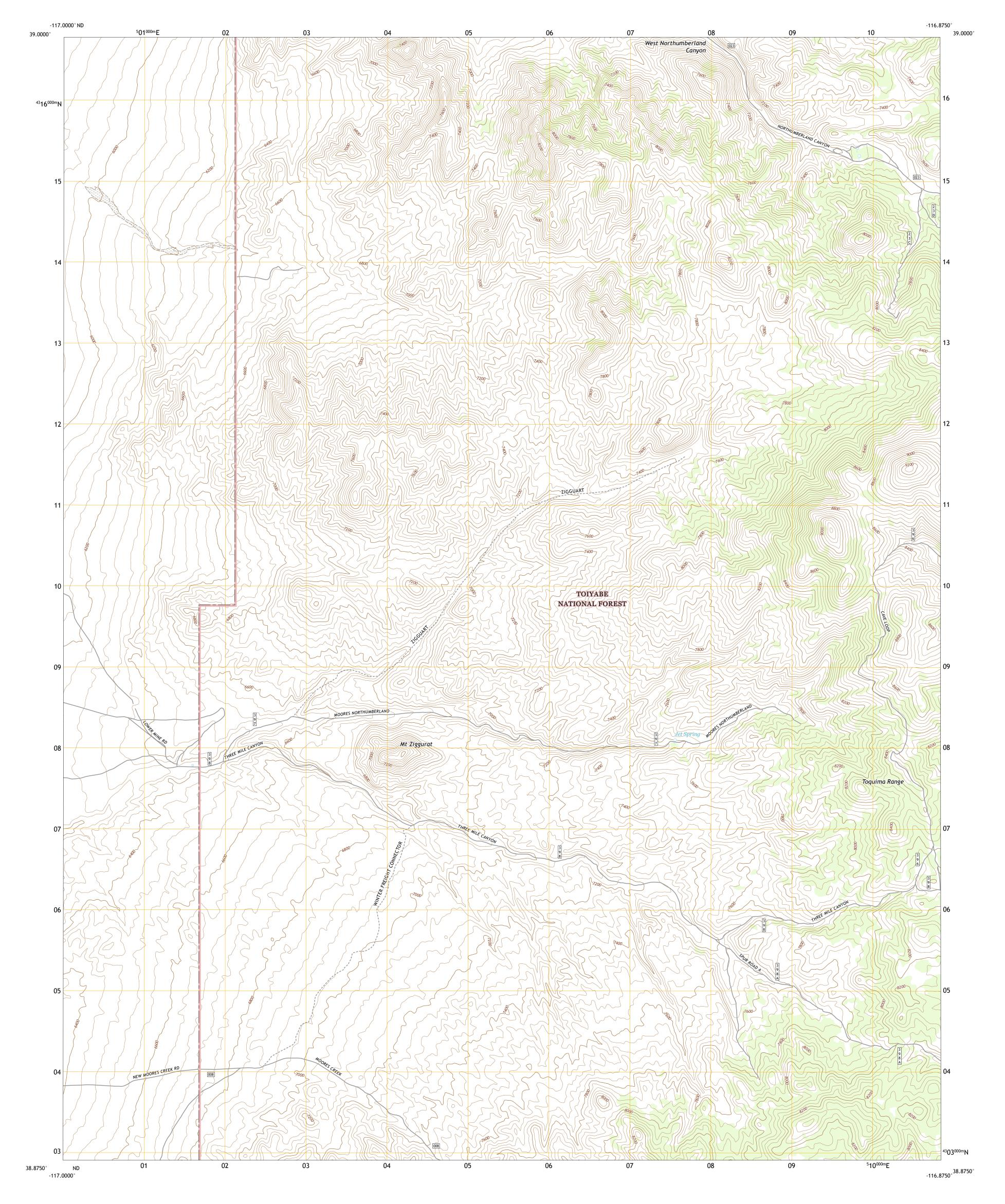


## U.S. DEPARTMENT OF THE INTERIOR U.S. GEOLOGICAL SURVEY



USSEST SEPARCE USSEST

JET SPRING QUADRANGLE NEVADA - NYE COUNTY 7.5-MINUTE SERIES

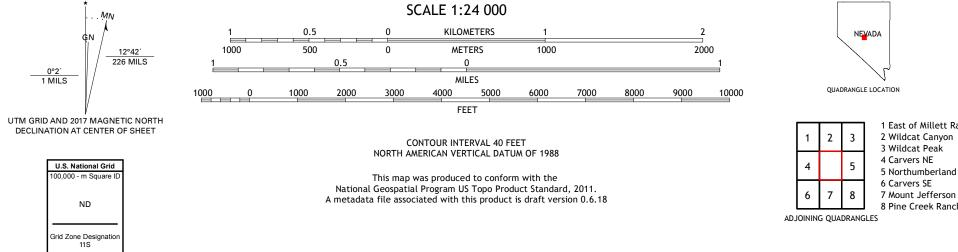


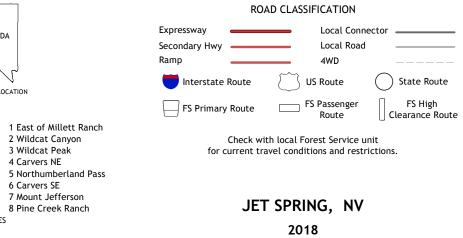
**Produced by the United States Geological Survey** North American Datum of 1983 (NAD83) World Geodetic System of 1984 (WGS84). Projection and 1 000-meter grid:Universal Transverse Mercator, Zone 11S This map is not a legal document. Boundaries may be generalized for this map scale. Private lands within government reservations may not be shown. Obtain permission before entering private lands.

Imagery......NAIP, July 2015 - September 2015 Roads......U.S. Census Bureau, 2018 Roads within US Forest Service Lands.......FSTopo Data with limited Forest Service updates, 2018 Names......GNIS, 1980 - 2011 Hydrography.....GNIS, 1980 - 2011 Hydrography Dataset, 2004 Contours.....Multiple sources; see metadata file 2016 - 2017 Public Land Survey System......BLM, 2018 Wetlands......FWS National Wetlands Inventory 1980 - 1986

\_\_\_\_\_0°2′\_\_\_\_ 1 MILS

ND





## NSN. 7643016385317 NGA REF NO. US GS X 24 K 2 2 5 8 6