


⁷61^{000m}E

-114.0000° 38.5000°

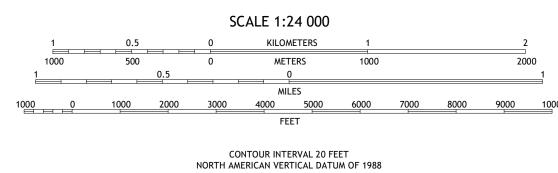
Produced by the United States Geological Survey

38.5000°

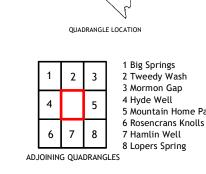
-114.1250°



QC TH



This map was produced to conform with the National Geospatial Program US Topo Product Standard.



NEVADA