

MILES

FEET

CONTOUR INTERVAL 40 FEET NORTH AMERICAN VERTICAL DATUM OF 1988

This map was produced to conform with the National Geospatial Program US Topo Product Standard, 2011. A metadata file associated with this product is draft version 0.6.1

5000

6000

7000

8000

10000

Third Butte East

Sixmile Canyon

cramen

Pass

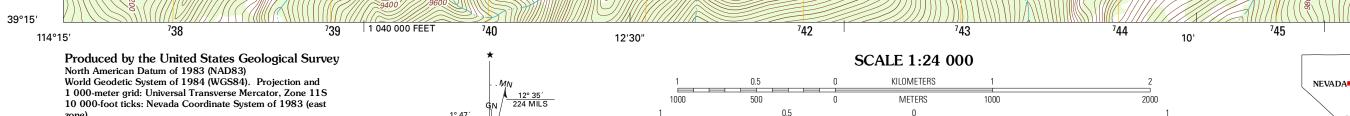
Mount Moriah

Old Mans

Canyon

9000

4000



1000

2000

3000

<u>1° 47′</u> 32 MILS

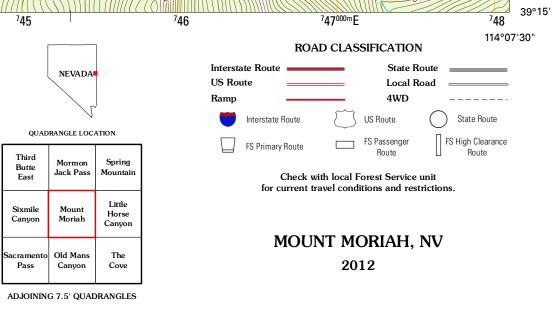
UTM GRID AND 2012 MAGNETIC NORTH DECLINATION AT CENTER OF SHEET

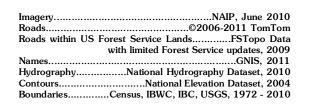
U.S. National Grid

00,000-m Square ID

QD

Grid Zone Designatio 11S





zone)