
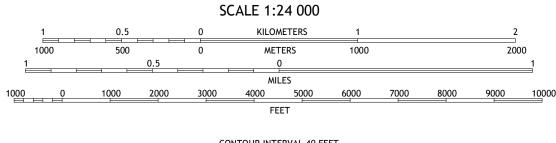




North American Datum of 1983 (NAD83) World Geodetic System of 1984 (WGS84). Projection and 1 000-meter grid:Universal Transverse Mercator, Zone 11T\11S This map is not a legal document. Boundaries may be generalized for this map scale. Private lands within government reservations may not be shown. Obtain permission before entering private lands. ImageryNAIP, July 2015 - September 2015RoadsU.S. Census Bureau, 2018NamesGNIS, Not AvailableHydrographyNational Hydrography Dataset, 2004 - 2014ContoursNational Elevation Dataset, 1999BoundariesMultiple sources; see metadata file 2016 - 2017Public Land Survey SystemBLM, 2018WetlandsFWS National Wetlands Inventory 1980 - 1986

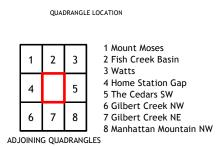


Grid Zone Designation









Secondary Hwy

Interstate Route

Ramp

Local Road

State Route

4WD

US Route