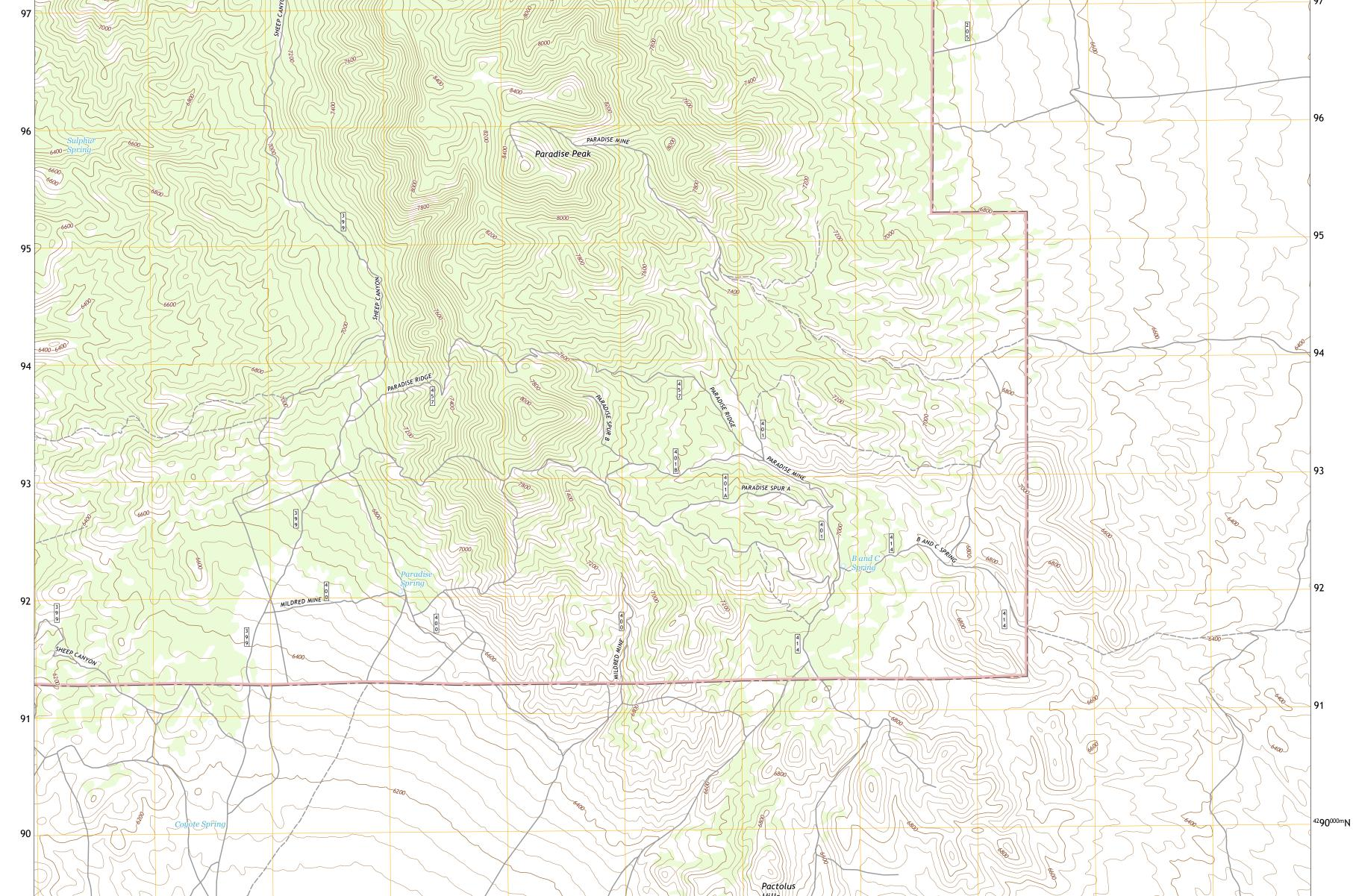


Paradise Range Cottonwood Canyon TOIYABE NATIONAL FOREST LUM SPRING






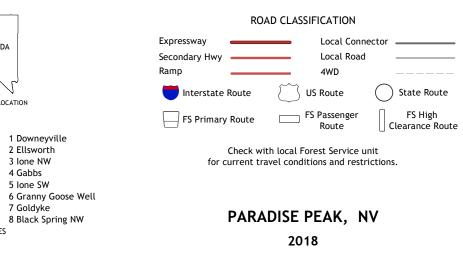
**Produced by the United States Geological Survey** North American Datum of 1983 (NAD83) World Geodetic System of 1984 (WGS84). Projection and 1 000-meter grid:Universal Transverse Mercator, Zone 11S This map is not a legal document. Boundaries may be generalized for this map scale. Private lands within government reservations may not be shown. Obtain permission before entering private lands.

99

98

.....NAIP, May 2015 - September 2015 Imagery..... Roads..... 





4 Gabbs

98