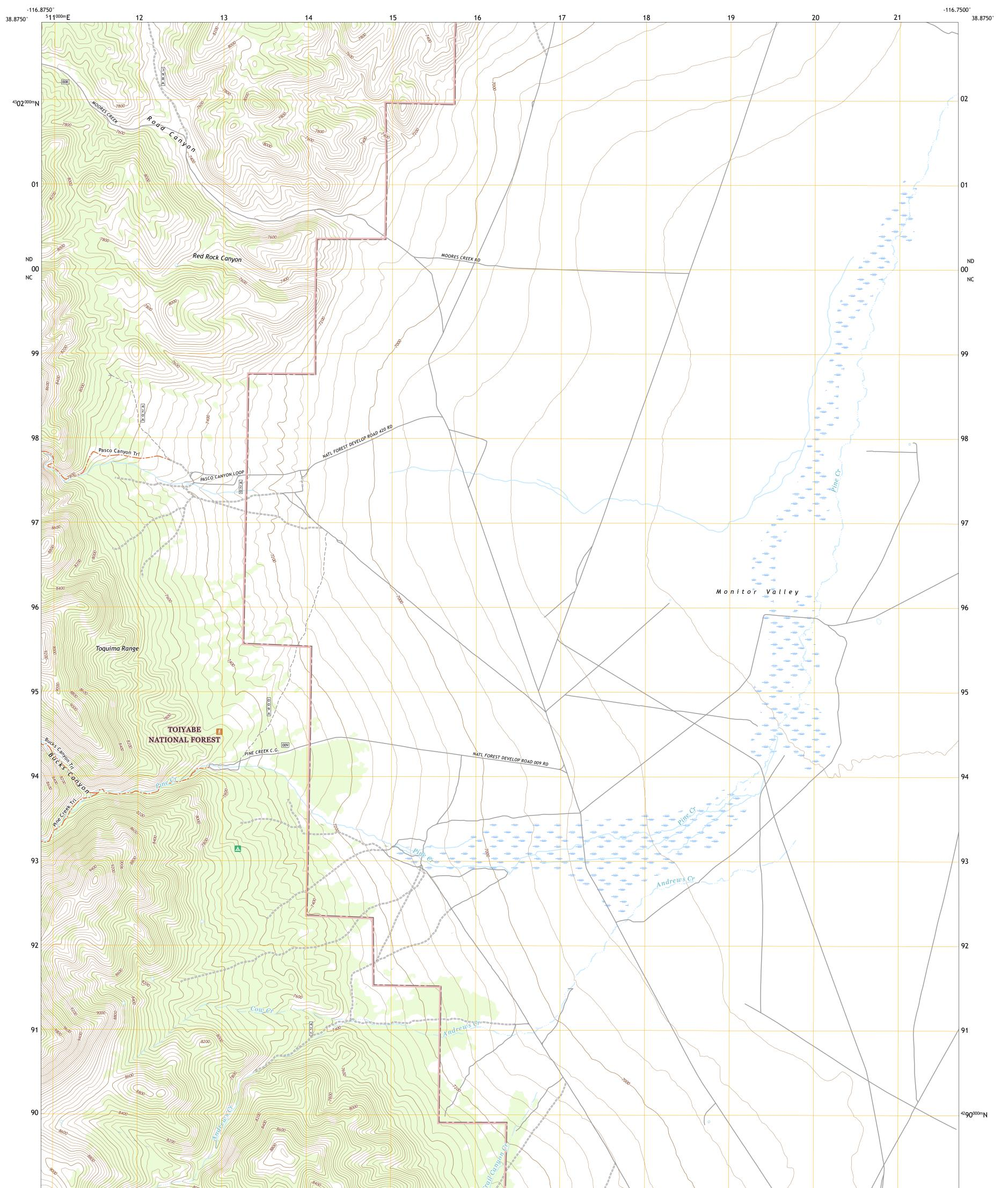


U.S. DEPARTMENT OF THE INTERIOR U.S. GEOLOGICAL SURVEY

The National Map US Topo



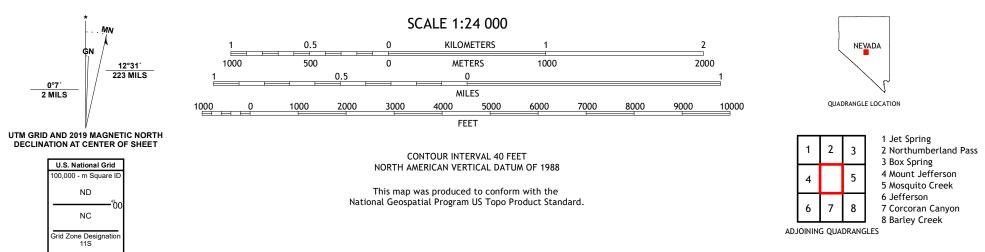
PINE CREEK RANCH QUADRANGLE NEVADA - NYE COUNTY 7.5-MINUTE SERIES



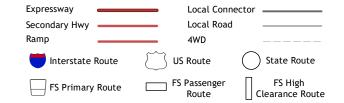


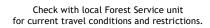
Produced by the United States Geological Survey North American Datum of 1983 (NAD83) World Geodetic System of 1984 (WGS84). Projection and 1 000-meter grid:Universal Transverse Mercator, Zone 11S This map is not a legal document. Boundaries may be generalized for this map scale. Private lands within government reservations may not be shown. Obtain permission before entering private lands.

Imagery.NAIP, July 2017 - November 2017Roads.U.S. Census Bureau, 2016 - 2018Roads within US Forest Service Lands.FSTopo Datawith limited Forest Service updates, 2018Names.GNIS, 1980 - 2021Hydrography.National Hydrography Dataset, 2006 - 2020Contours.National Elevation Dataset, 2001Boundaries.Multiple sources; see metadata file 2017 - 2021Public Land Survey System.BLM, 2020Wetlands.FWS National Wetlands Inventory 1980 - 1986



ROAD CLASSIFICATION





PINE CREEK RANCH, NV

2021