
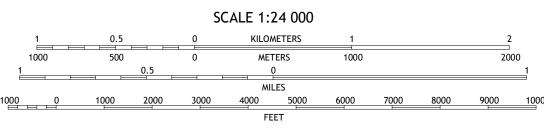




Produced by the United States Geological Survey

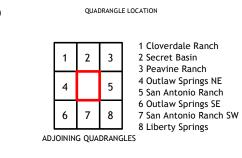


Grid Zone Designatio 11S



CONTOUR INTERVAL 20 FEET NORTH AMERICAN VERTICAL DATUM OF 1988

This map was produced to conform with the National Geospatial Program US Topo Product Standard, 2011. A metadata file associated with this product is draft version 0.6.18



State Route

ROAD CLASSIFICATION