

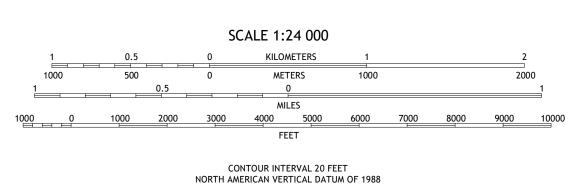
UTM GRID AND 2019 MAGNETIC NORTH DECLINATION AT CENTER OF SHEET

U.S. National Grid 100,000 - m Square ID

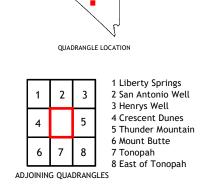
MC

Grid Zone Designatio 11S


entering private lands.



This map was produced to conform with the National Geospatial Program US Topo Product Standard.



NEVADA



Secondary Hwy -

Interstate Route

ROAD CLASSIFICATION

US Route

Local Road

State Route

4WD