
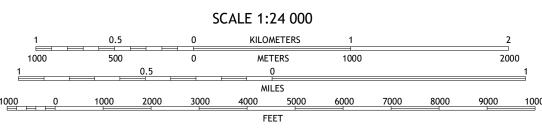


Produced by the United States Geological Survey



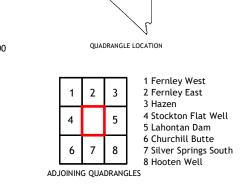
LD

Grid Zone Designation



CONTOUR INTERVAL 40 FEET NORTH AMERICAN VERTICAL DATUM OF 1988

This map was produced to conform with the National Geospatial Program US Topo Product Standard.



■ NEVADA

ROAD CLASSIFICATION