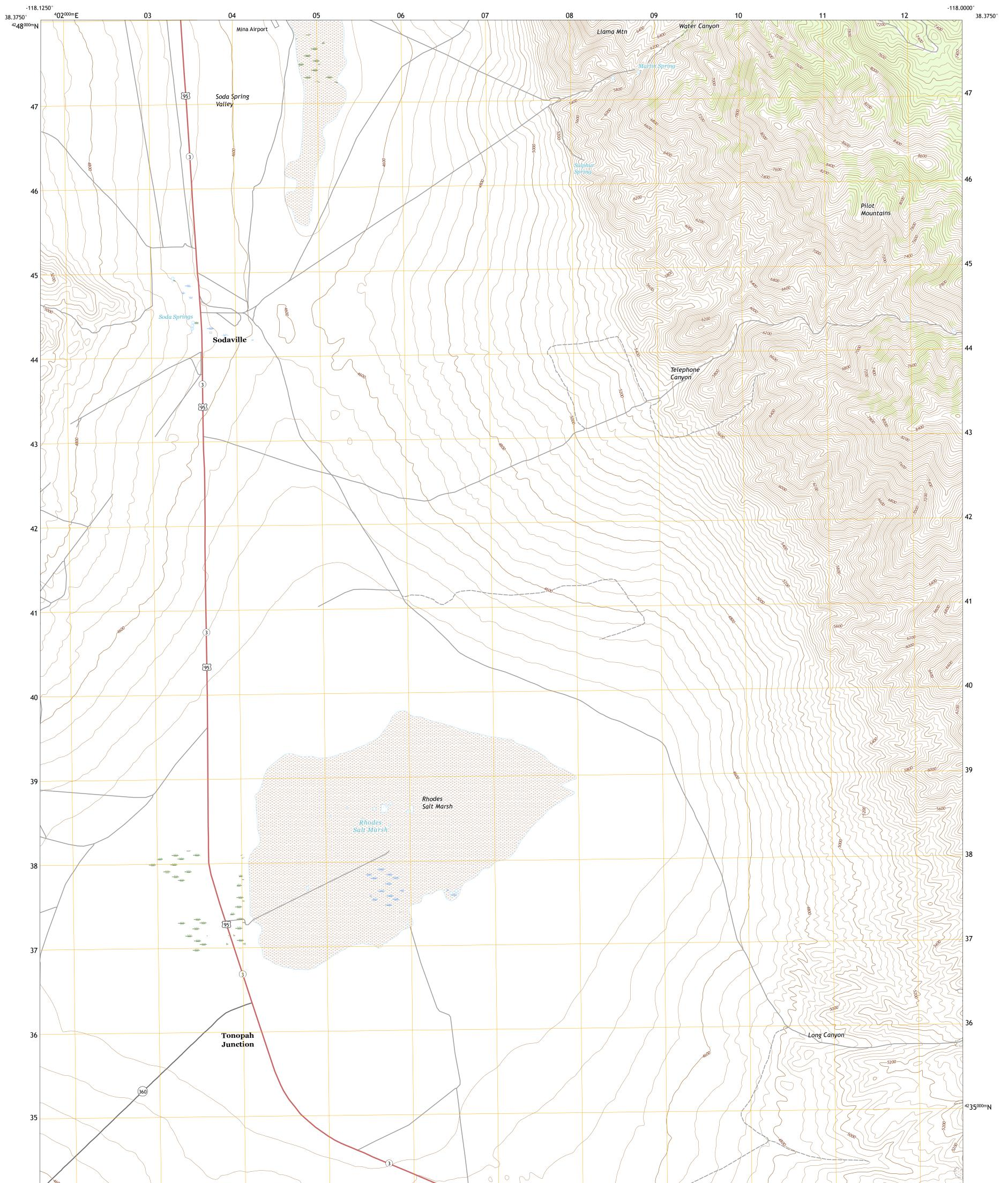



U.S. DEPARTMENT OF THE INTERIOR U.S. GEOLOGICAL SURVEY



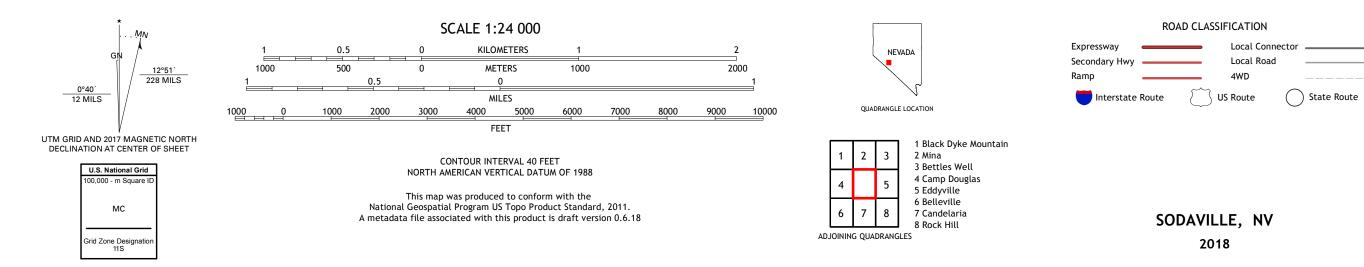
SODAVILLE QUADRANGLE NEVADA - MINERAL COUNTY 7.5-MINUTE SERIES





Produced by the United States Geological Survey North American Datum of 1983 (NAD83) World Geodetic System of 1984 (WGS84). Projection and 1 000-meter grid:Universal Transverse Mercator, Zone 11S This map is not a legal document. Boundaries may be generalized for this map scale. Private lands within government reservations may not be shown. Obtain permission before entering private lands.

Imagery......NAIP, May 2015 - September 2015 Roads......U.S. Census Bureau, 2018 Names......GNIS, 1980 - 2011 Hydrography......GNIS, 1980 - 2011 Contours.....National Hydrography Dataset, 2002 Contours.....National Elevation Dataset, 2003 Boundaries.....Multiple sources; see metadata file 2016 - 2017 Public Land Survey System......BLM, 2018 Wetlands......BLM, 2013



NSN. 7643016386009 NGA REF NO. US GS X 24 K 4 1987