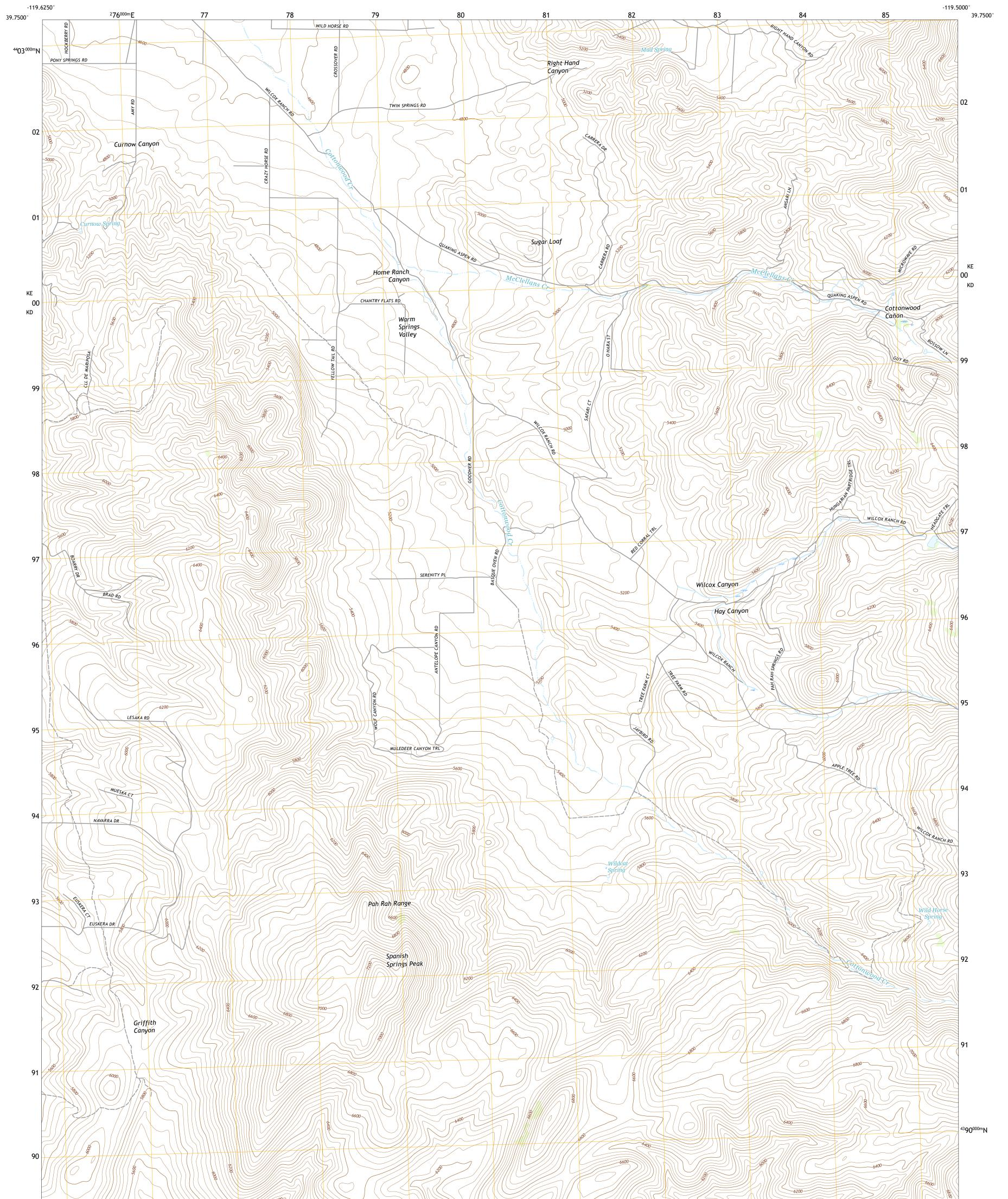
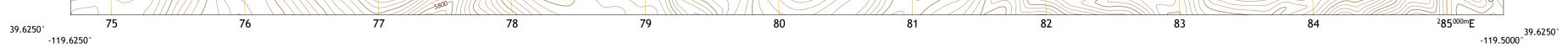


U.S. DEPARTMENT OF THE INTERIOR U.S. GEOLOGICAL SURVEY



SPANISH SPRINGS PEAK QUADRANGLE NEVADA - WASHOE COUNTY 7.5-MINUTE SERIES





Produced by the United States Geological Survey North American Datum of 1983 (NAD83) World Geodetic System of 1984 (WGS84). Projection and 1 000-meter grid:Universal Transverse Mercator, Zone 11S This map is not a legal document. Boundaries may be generalized for this map scale. Private lands within government reservations may not be shown. Obtain permission before entering private lands.

 Imagery......NAIP, June 2015 - September 2015

 Roads......U.S.
 Census
 Bureau,
 2018

 Names......GNIS, 1980 - 2011


 Hydrography.....National Hydrography Dataset,
 2005 - 2011

 Contours.....National Elevation Dataset,
 2001

 Boundaries.....Multiple sources;
 see metadata file
 2016 - 2017

 Public Land Survey System......BLM,
 2018

 Wetlands......FWS National Wetlands Inventory
 1999 - 2013



NSN. 7 6 4 3 0 1 6 3 8 6 0 2 9 NGA REF NO. US GS X 2 4 K 4 2 4 0 0