
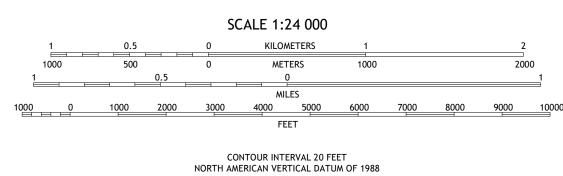


37.1250°

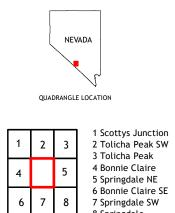
-117.0000°



Grid Zone Designation



This map was produced to conform with the National Geospatial Program US Topo Product Standard.



ADJOINING QUADRANGLES

8 Springdale

07



⁵11^{000m}E -116.8750° 37.1250°