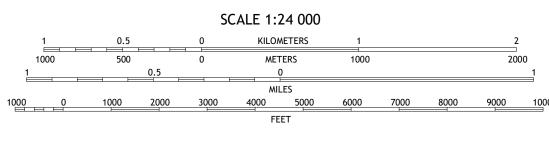
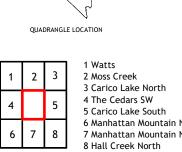


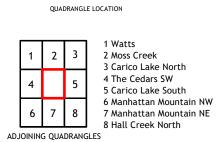
Grid Zone Designat 11T 40°N



CONTOUR INTERVAL 40 FEET NORTH AMERICAN VERTICAL DATUM OF 1988

This map was produced to conform with the National Geospatial Program US Topo Product Standard.





Secondary Hwy -

Interstate Route

Local Road

State Route

4WD

US Route