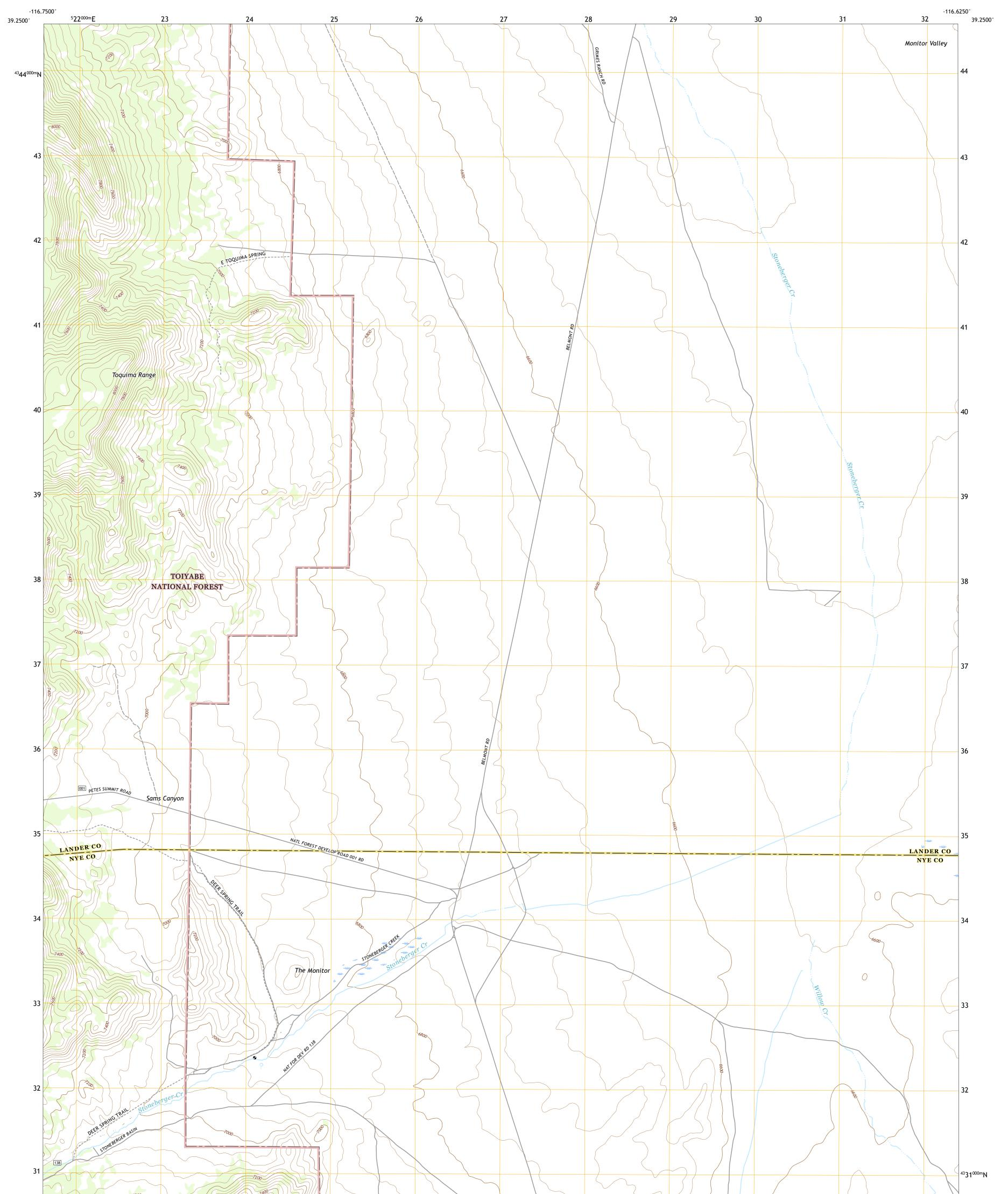




UTS STATE


THE MONITOR QUADRANGLE NEVADA 7.5-MINUTE SERIES

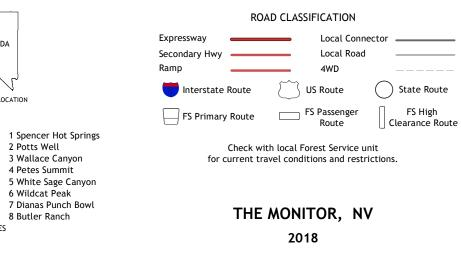




Produced by the United States Geological Survey North American Datum of 1983 (NAD83) World Geodetic System of 1984 (WGS84). Projection and 1 000-meter grid:Universal Transverse Mercator, Zone 11S This map is not a legal document. Boundaries may be generalized for this map scale. Private lands within government reservations may not be shown. Obtain permission before entering private lands.

| Imagery | | NAIP, June 2 | 2015 - Septembe | er 2015 |
|--------------------------|----------------|-----------------|-----------------|---------|
| Roads | U.S | . Census | Bureau, | 2018 |
| Roads within US Forest | Service La | nds | FSTopo | Data |
| | with li | mited Forest S | ervice updates | , 2018 |
| Names | | | GNIS, | 1980 |
| Hydrography | National | Hydrography | Dataset, | 2006 |
| Contours | Nat | ional Elevation | Dataset, 2001 | - 2004 |
| BoundariesMultiple | sources; see | metadata | file 2016 - | 2017 |
| Public Land Survey Syste | m | | BLM, | 2018 |
| WetlandsFWS N | lational Wetla | inds Inventor | -v 1980 - | 1986 |





NSN. 7643016386134 NGA REF NO. US GSX24K44748