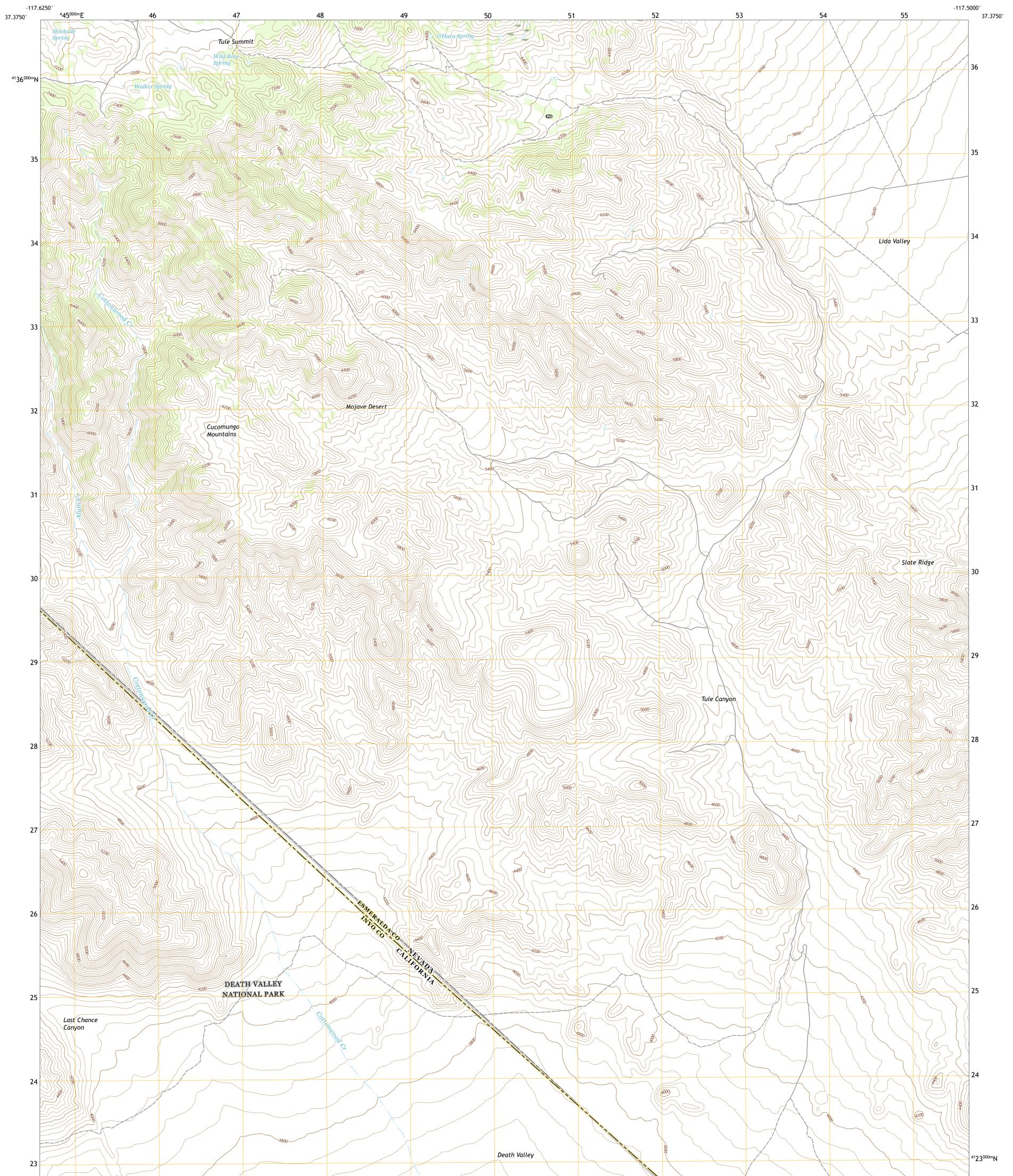



## U.S. DEPARTMENT OF THE INTERIOR U.S. GEOLOGICAL SURVEY



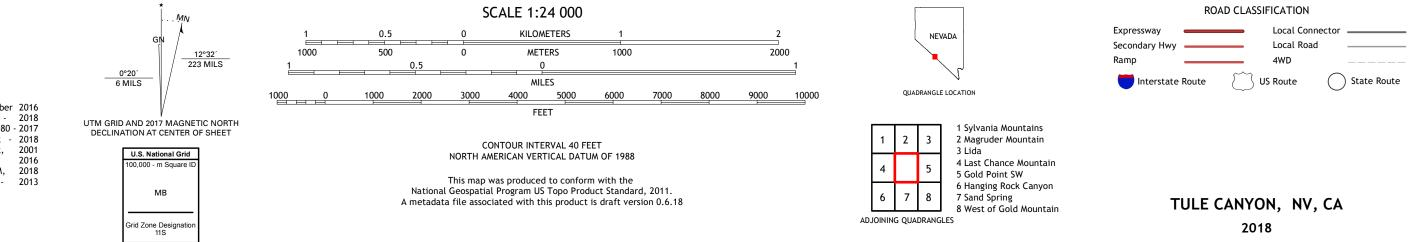
TULE CANYON QUADRANGLE NEVADA - CALIFORNIA 7.5-MINUTE SERIES





Produced by the United States Geological Survey North American Datum of 1983 (NAD83) World Geodetic System of 1984 (WGS84). Projection and 1 000-meter grid:Universal Transverse Mercator, Zone 11S This map is not a legal document. Boundaries may be generalized for this map scale. Private lands within government reservations may not be shown. Obtain permission before entering private lands.

Imagery......NAIP, May 2015 - October 2016 Roads......GNIS, 1980 - 2017 Names......GNIS, 1980 - 2017 Hydrography......GNIS, 1980 - 2017 Contours.....National Hydrography Dataset, 2002 - 2018 Contours.....National Elevation Dataset, 2001 Boundaries.....Multiple sources; see metadata file 2016 Public Land Survey System......BLM, 2018 Wetlands.....FWS National Wetlands Inventory 1980 - 2013



## NSN. 7 6 4 3 0 1 6 3 8 6 1 9 7 NGA REF NO. US GS X 2 4 K 4 5 8 7 1