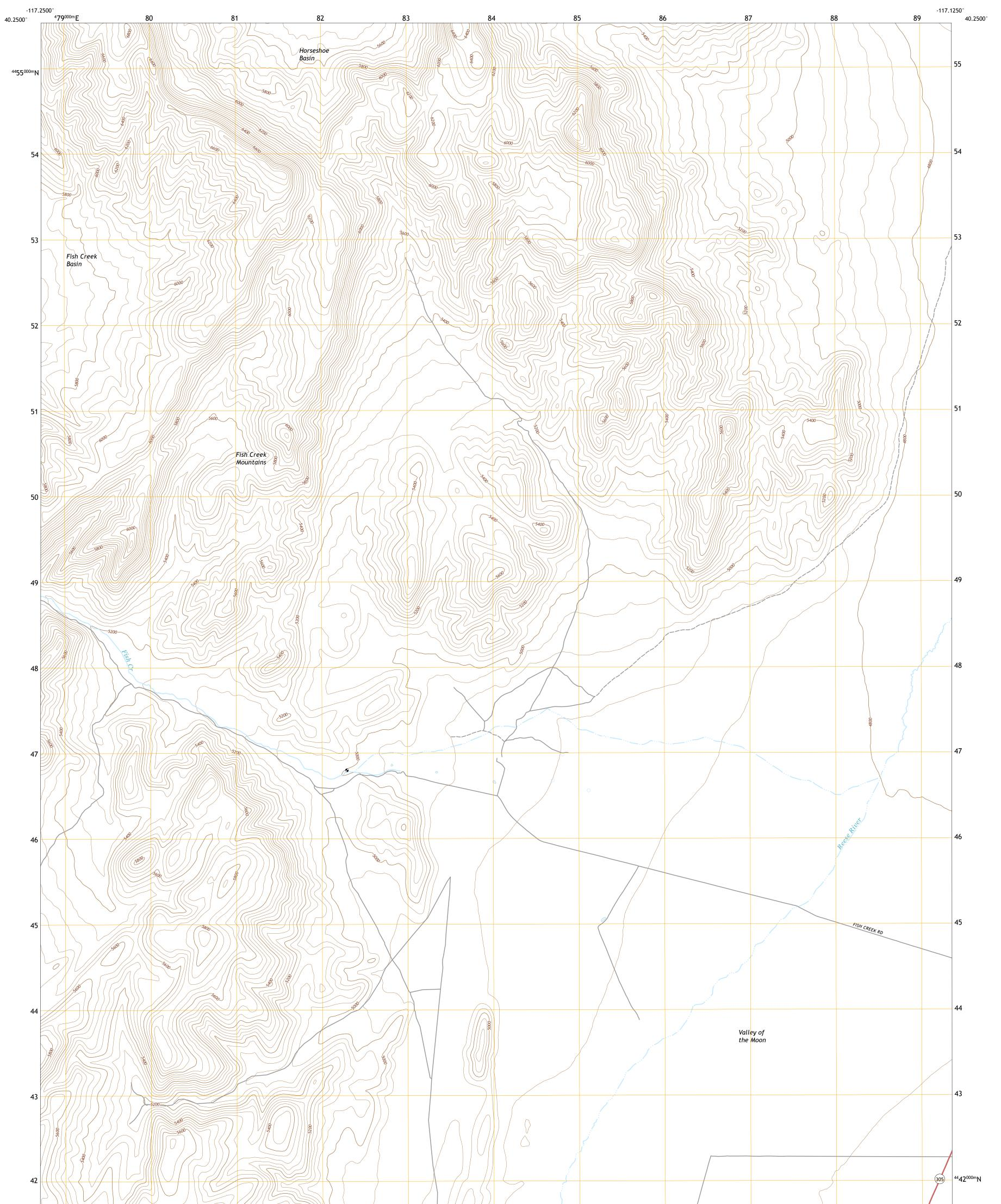
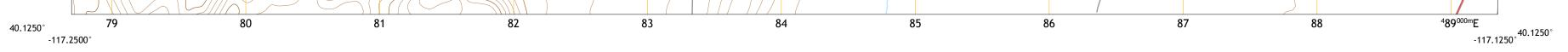


U.S. DEPARTMENT OF THE INTERIOR U.S. GEOLOGICAL SURVEY



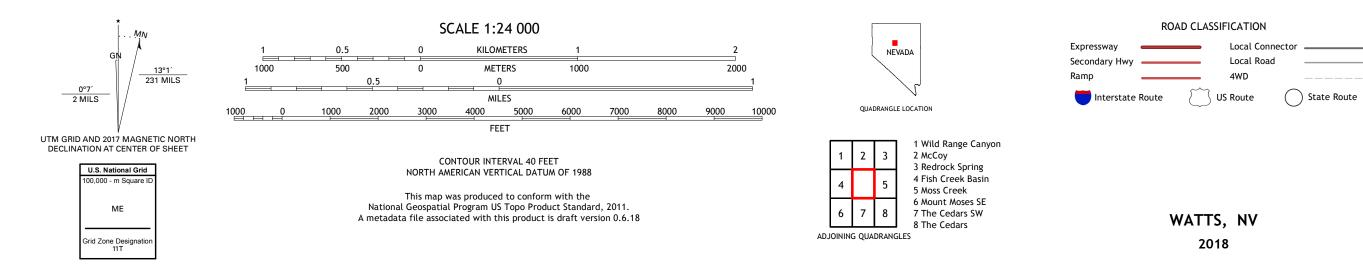
WATTS QUADRANGLE NEVADA - LANDER COUNTY 7.5-MINUTE SERIES





Produced by the United States Geological Survey North American Datum of 1983 (NAD83) World Geodetic System of 1984 (WGS84). Projection and 1 000-meter grid:Universal Transverse Mercator, Zone 11T This map is not a legal document. Boundaries may be generalized for this map scale. Private lands within government reservations may not be shown. Obtain permission before entering private lands.

Imagery......NAIP, July 2015 - September 2015 Roads......U.S. Census Bureau, 2018 Names......GNIS, 1980 - 1990 Hydrography......National Hydrography Dataset, 2004 Contours.....National Elevation Dataset, 1999 Boundaries.....Multiple sources; see metadata file 2016 - 2017 Public Land Survey System......BLM, 2018 Wetlands......BWS National Wetlands Inventory 1980 - 1986



NSN. 7 6 4 3 0 1 6 3 8 6 2 7 3 2 NGA REF NO. US GSX24 K 4 7 7 3 2