
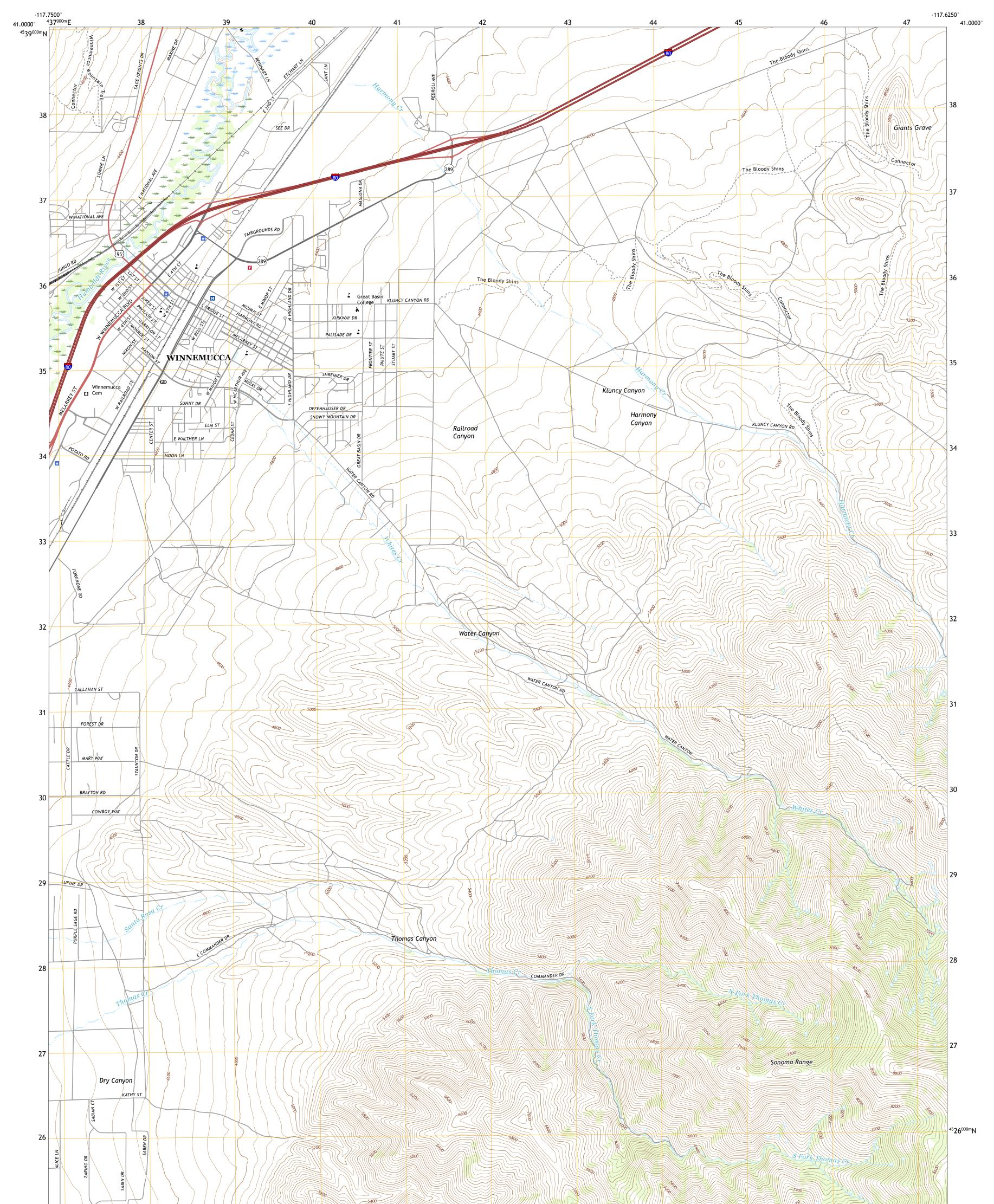


U.S. DEPARTMENT OF THE INTERIOR U.S. GEOLOGICAL SURVEY



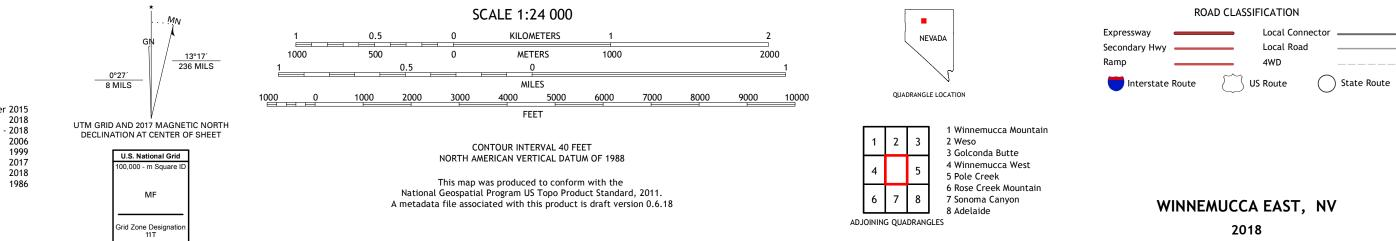






Produced by the United States Geological Survey North American Datum of 1983 (NAD83) World Geodetic System of 1984 (WGS84). Projection and 1 000-meter grid:Universal Transverse Mercator, Zone 11T This map is not a legal document. Boundaries may be generalized for this map scale. Private lands within government reservations may not be shown. Obtain permission before entering private lands.

Imagery......NAIP, June 2015 - September 2015Roads......DisconservertNames.......GNIS, 1990 - 2018Hydrography.....NationalHydrography.....NationalHydrography.....NationalHydrography.....NationalHydrography......NationalHydrography......Budatest, 1999Boundaries......Multiple sources; see metadata file2016 - 2017PublicLandSurveySystem.......BLM, 2018Wetlands......FWSNationalWetlandsInventory1980 - 1986



NSN. 7 6 4 3 0 1 6 3 8 6 3 6 8 NGA REF NO. US GSX 2 4 K 4 9 4 9 6