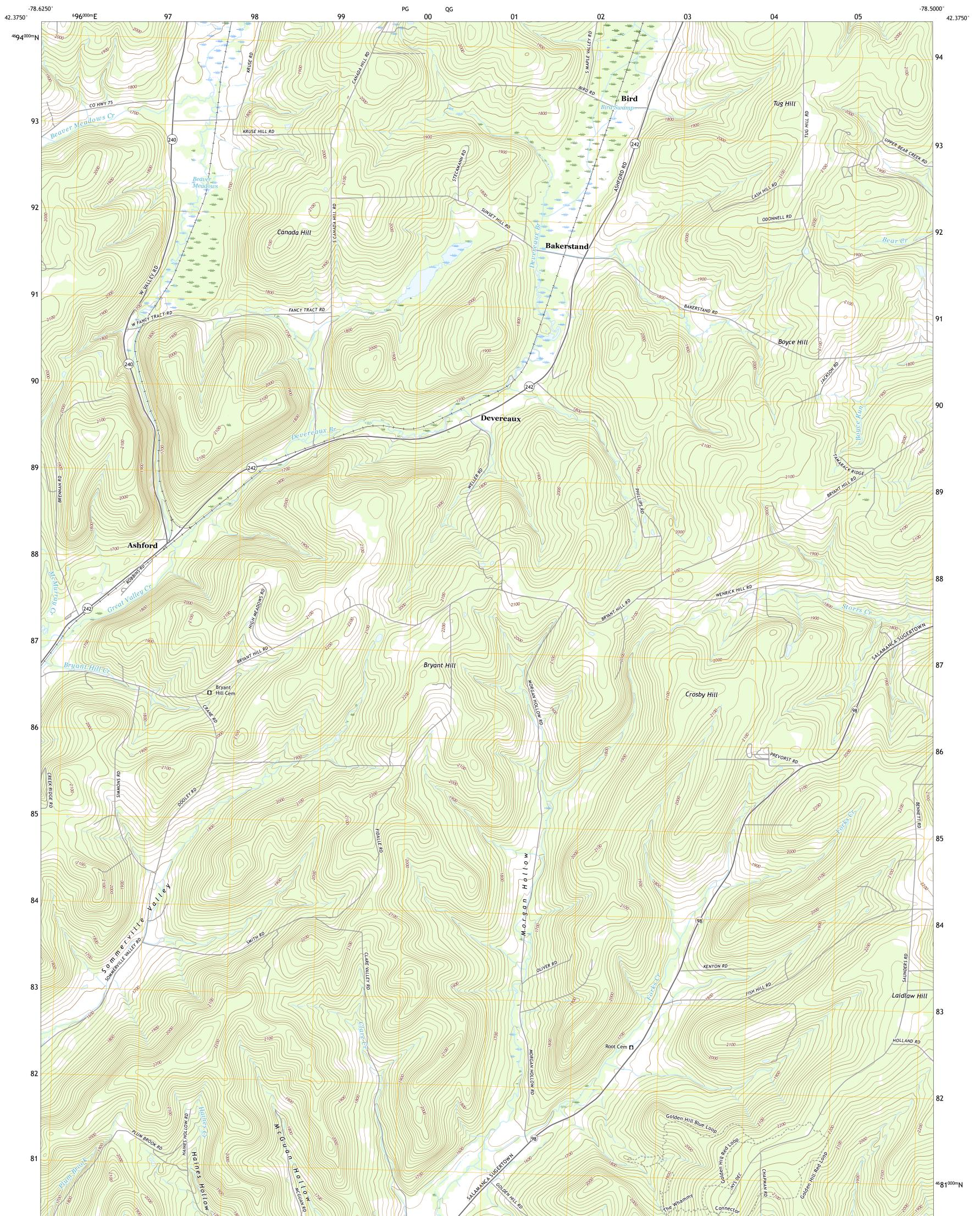



U.S. DEPARTMENT OF THE INTERIOR U.S. GEOLOGICAL SURVEY



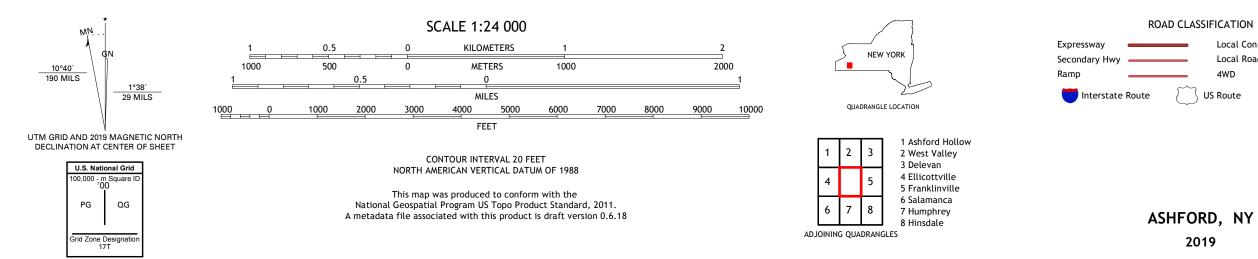
ASHFORD QUADRANGLE NEW YORK - CATTARAUGUS COUNTY 7.5-MINUTE SERIES





Produced by the United States Geological Survey North American Datum of 1983 (NAD83) World Geodetic System of 1984 (WGS84). Projection and 1 000-meter grid:Universal Transverse Mercator, Zone 17T This map is not a legal document. Boundaries may be generalized for this map scale. Private lands within government reservations may not be shown. Obtain permission before entering private lands.

......NAIP, October 2017 - December 2017U.S. Census Bureau, 2016GNIS, 1980 - 2017National Hydrography Dataset, 1899 - 2019National Elevation Dataset, 1999 purces; see metadata file 2017 - 2018 Imagery... Roads..... Names..... Hydrography..... Contours.... Boundaries... ...Multiple sources; Wetlands... ..FWS 1985 National Wetlands Inventory



Local Connector

State Route

Local Road

4WD