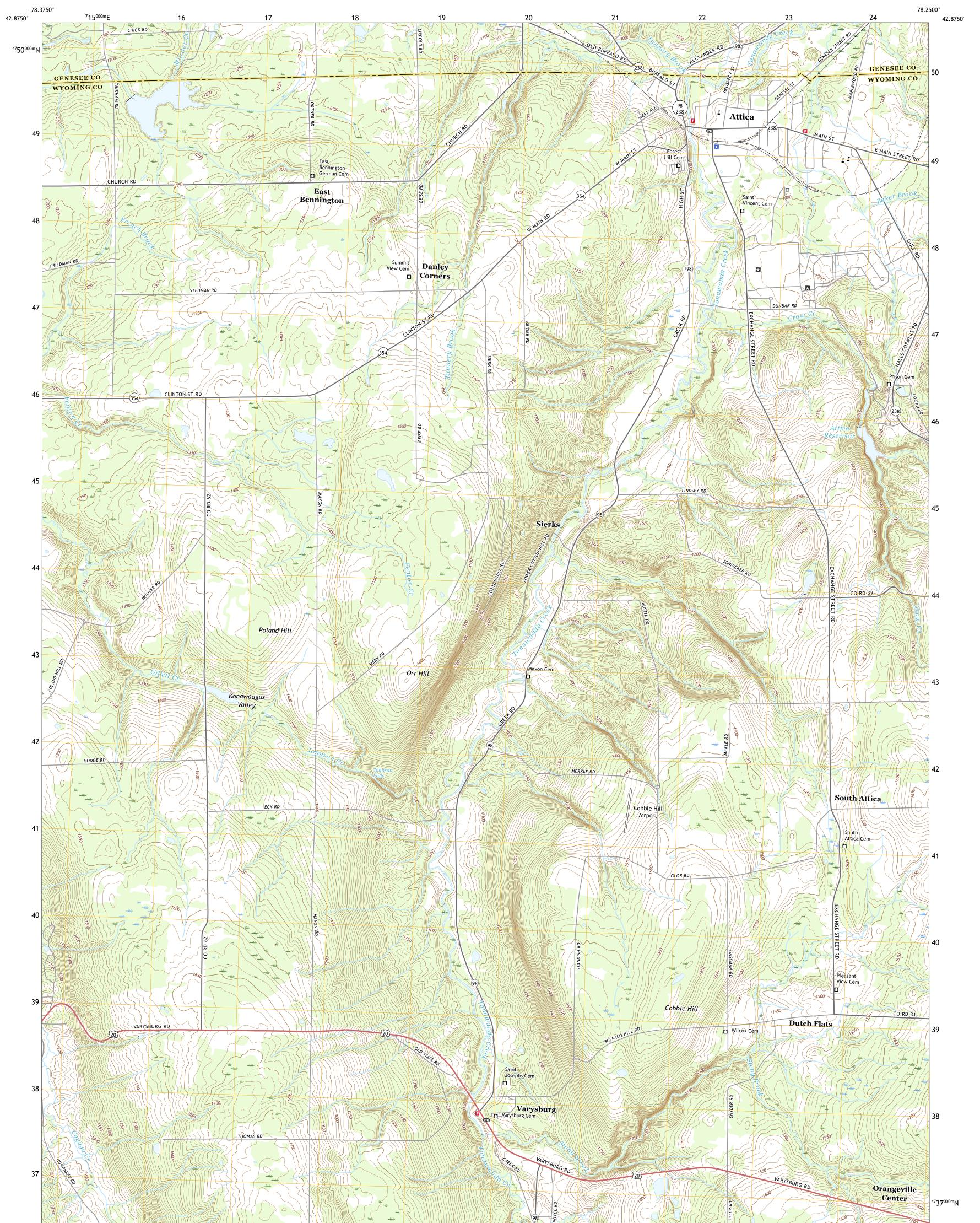



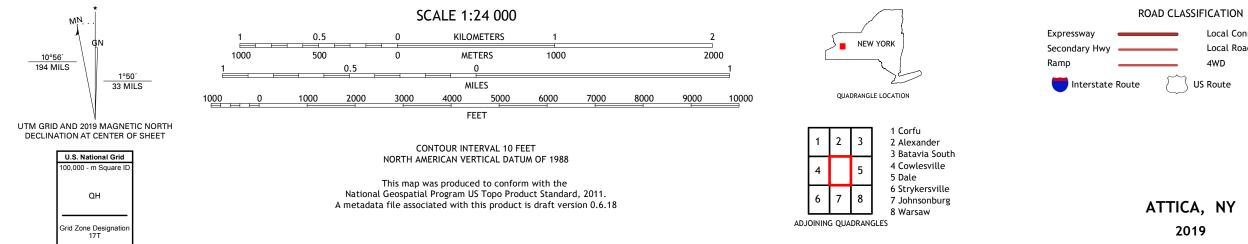
ATTICA QUADRANGLE NEW YORK 7.5-MINUTE SERIES





Produced by the United States Geological Survey North American Datum of 1983 (NAD83) World Geodetic System of 1984 (WGS84). Projection and 1 000-meter grid:Universal Transverse Mercator, Zone 17T This map is not a legal document. Boundaries may be generalized for this map scale. Private lands within government reservations may not be shown. Obtain permission before entering private lands.

......NAIP, September 2017 - December 2017 U.S. Census Bureau, 2016GNIS, 1980 - 2017 nal Hydrography Dataset, 2003 - 2019 ..National Elevation Dataset, 1999 see metadata file 2017 - 2018 Imagery.... Roads..... Names.....National Hydrography Dataset, 2003 -.....National Elevation Dataset,Multiple sources; see metadata file 2017 -Hydrography..... Contours.. Boundaries... ..FWS 1995 Wetlands... National Wetlands Inventory



NSN. 7643016386430 NGA REF NO. US GS X 24 K 1795

Local Connector

State Route

Local Road

4WD

2019