



Produced by the United States Geological Survey

North American Datum of 1983 (NAD83) World Geodetic System of 1984 (WGS84). Projection and 1 000-meter grid:Universal Transverse Mercator, Zone 18T


entering private lands.

Hydrography......

Imagery.... Roads..... Names.....

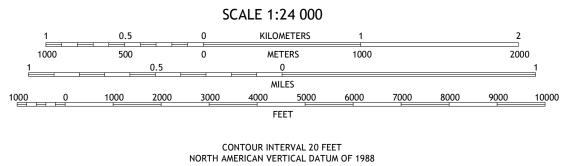
Boundaries...

Wetlands...

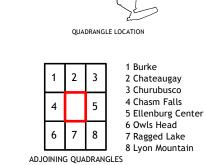


WQ

Grid Zone Designation



This map was produced to conform with the National Geospatial Program US Topo Product Standard, 2011. A metadata file associated with this product is draft version 0.6.18



NEW YORK

ROAD CLASSIFICATION

US Route

Secondary Hwy

Interstate Route

Local Road

4WD