


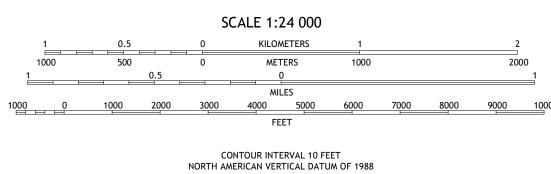
Wetlands Inventory 1994 - 1995

..FWS National

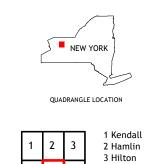
Wetlands...



Grid Zone Designation



This map was produced to conform with the National Geospatial Program US Topo Product Standard, 2011. A metadata file associated with this product is draft version 0.6.18



ADJOINING QUADRANGLES

4 Holley 5 Spencerport

6 Byron 7 Churchville 8 Clifton





