
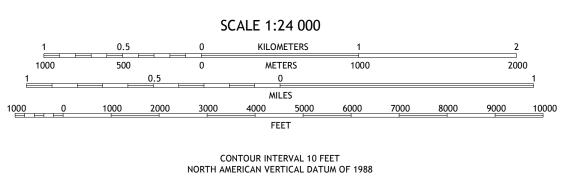


Wetlands Inventory 1985 - 2002

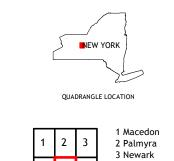


Grid Zone Designation 18T



This map was produced to conform with the National Geospatial Program US Topo Product Standard, 2011.

A metadata file associated with this product is draft version 0.6.18



ADJOINING QUADRANGLES

4 Canandaigua 5 Phelps

8 Stanley

6 Canandaigua Lake 7 Rushville

