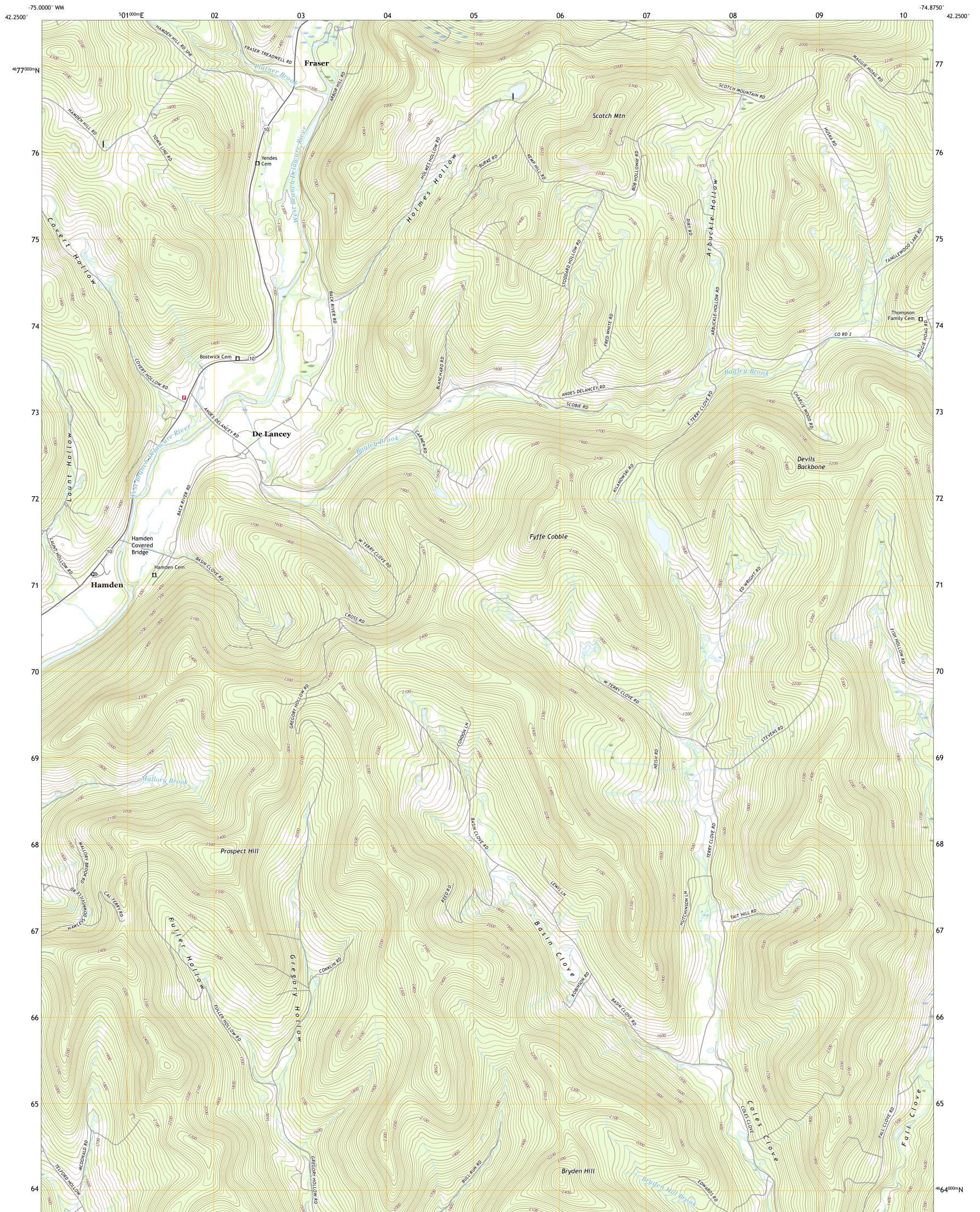



U.S. DEPARTMENT OF THE INTERIOR U.S. GEOLOGICAL SURVEY



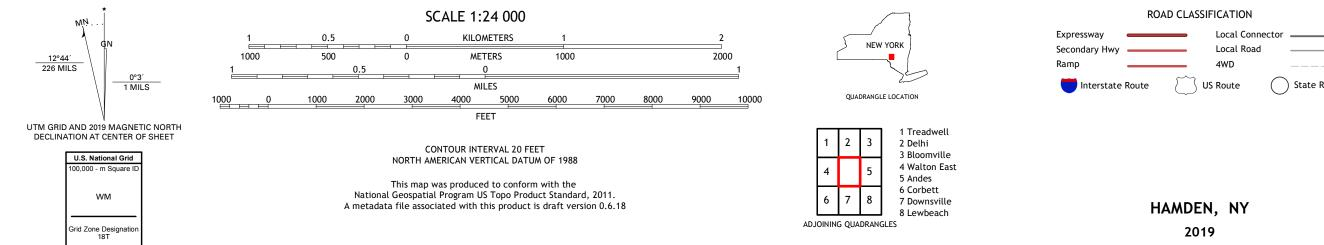
HAMDEN QUADRANGLE NEW YORK - DELAWARE COUNTY 7.5-MINUTE SERIES





Produced by the United States Geological Survey North American Datum of 1983 (NAD83) World Geodetic System of 1984 (WGS84). Projection and 1 000-meter grid:Universal Transverse Mercator, Zone 18T This map is not a legal document. Boundaries may be generalized for this map scale. Private lands within government reservations may not be shown. Obtain permission before entering private lands.

.....NAIP, October 2017 - December 2017 U.S. Census Bureau, 2016GNIS, 1980 - 2019National Hydrography Dataset, 1899 - 2019National Elevation Dataset, 1998 - 1999Multiple sources; see metadata file 2017 - 2018 Imagery.... Roads..... Names..... Hydrography..... Contours..... Boundaries... Wetlands... ..FWS National Wetlands Inventory 1990 - 2003



State Route