
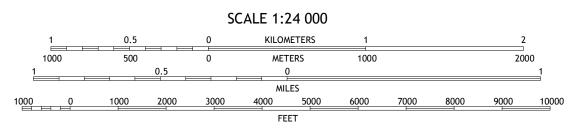


Imagery..... Roads...... Names..... Hydrography..... Contours.... Boundaries....Multiple ..FWS National Wetlands Inventory Not Available

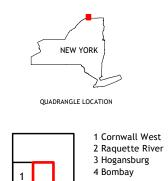


WQ

Grid Zone Designatio 18T



CONTOURS NOT PRESENT BECAUSE AVAILABLE ELEVATION DATA DO NOT MEET ACCURACY REQUIREMENTS This map was produced to conform with the National Geospatial Program US Topo Product Standard, 2011. A metadata file associated with this product is draft version 0.6.18



ADJOINING QUADRANGLES

