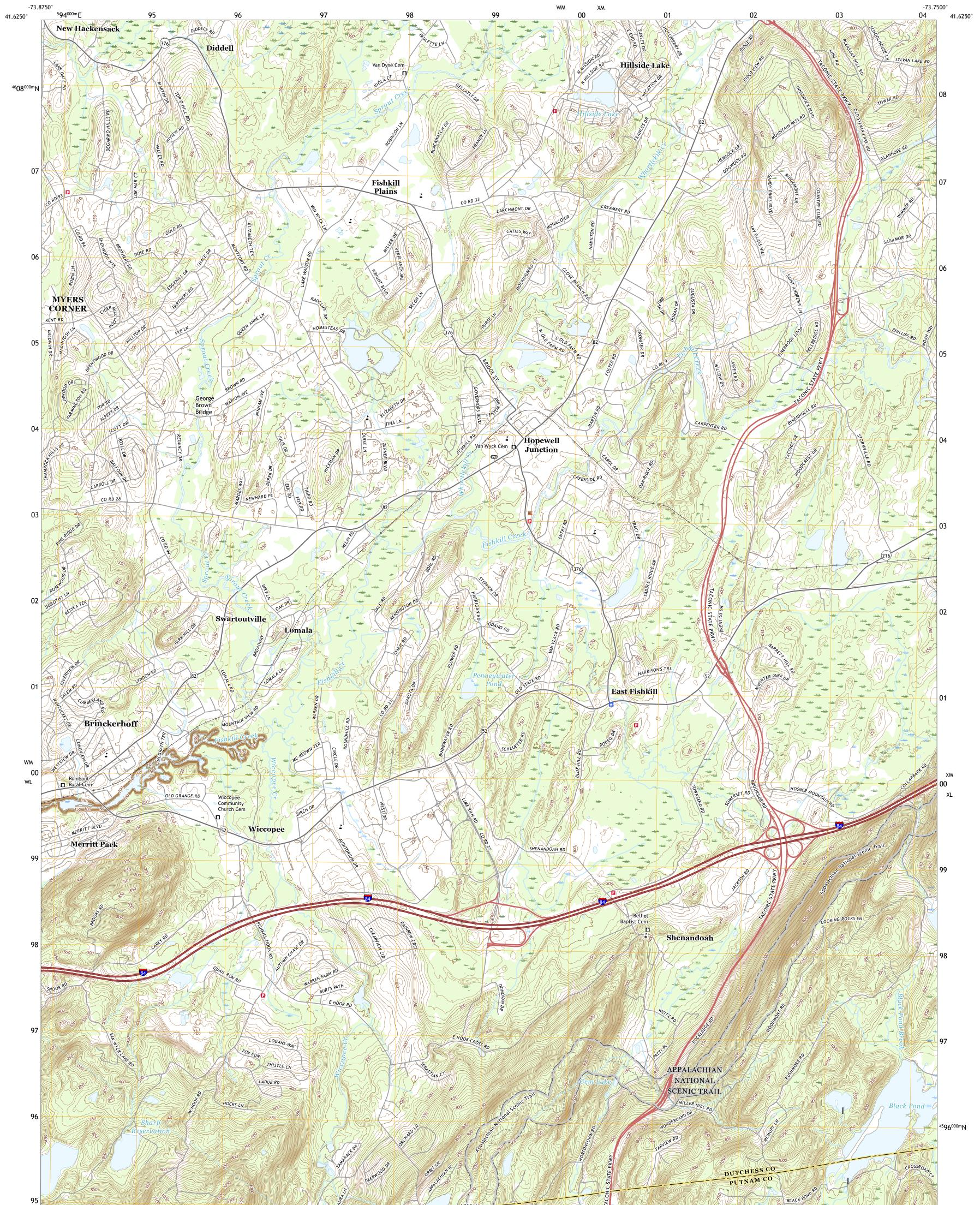
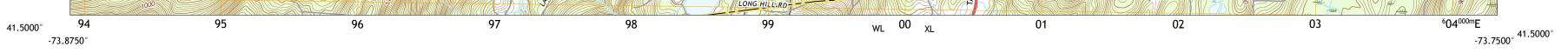


U.S. DEPARTMENT OF THE INTERIOR U.S. GEOLOGICAL SURVEY



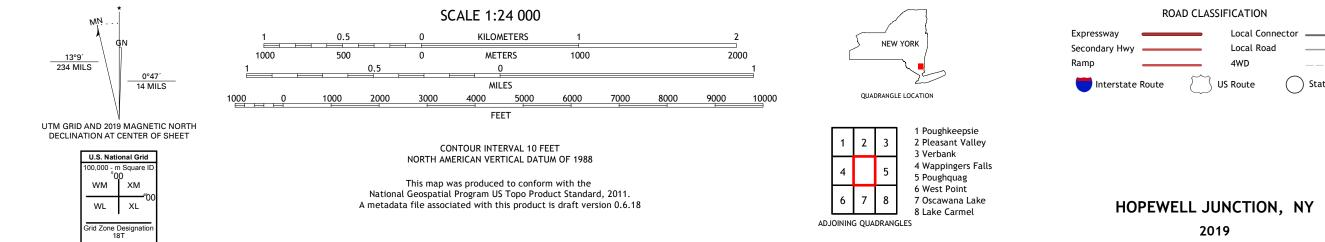
HOPEWELL JUNCTION QUADRANGLE NEW YORK 7.5-MINUTE SERIES





Produced by the United States Geological Survey North American Datum of 1983 (NAD83) World Geodetic System of 1984 (WGS84). Projection and 1 000-meter grid:Universal Transverse Mercator, Zone 18T This map is not a legal document. Boundaries may be generalized for this map scale. Private lands within government reservations may not be shown. Obtain permission before entering private lands.

.....NAIP, August 2017 - December 2017NAIP, August 2017 - December 2017 U.S. Census Bureau, 2016GNIS, 1980 - 2019National Hydrography Dataset, 1899 - 2016National Elevation Dataset, 1999 - 2016Multiple sources; see metadata file 2017 - 2018 Imagery.... Roads..... Names..... Hydrography..... Contours.. Boundaries... ..FWS National Wetlands Inventory 1990 - 2004 Wetlands...



NSN. 7643016386781

State Route