
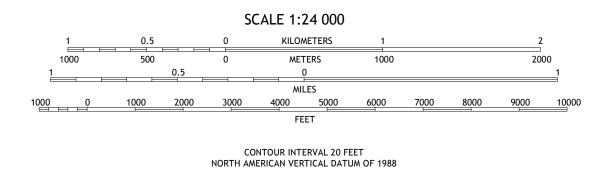


Wetlands...

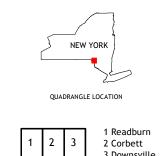
Wetlands



Grid Zone Designation



This map was produced to conform with the National Geospatial Program US Topo Product Standard, 2011. A metadata file associated with this product is draft version 0.6.18



ADJOINING QUADRANGLES

4 Fishs Eddy 5 Roscoe

6 Long Eddy 7 Callicoon 8 Jeffersonville

