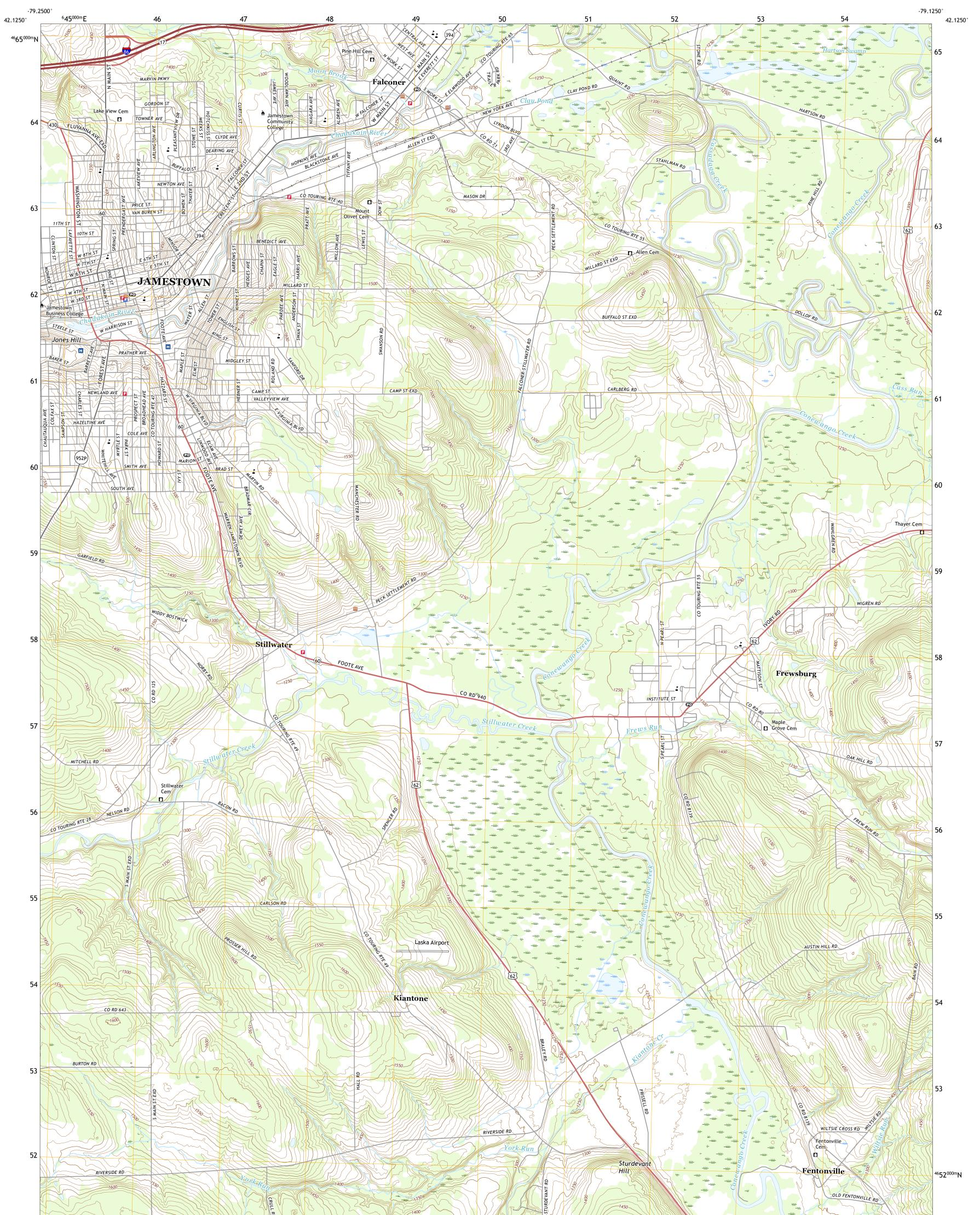
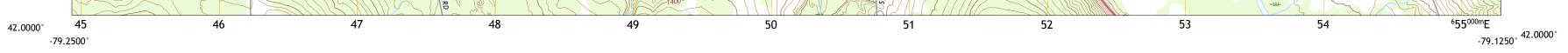


U.S. DEPARTMENT OF THE INTERIOR U.S. GEOLOGICAL SURVEY



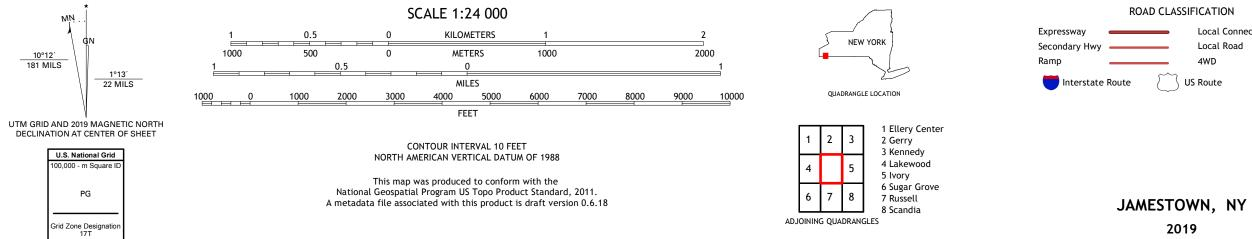
JAMESTOWN QUADRANGLE NEW YORK - CHAUTAUQUA COUNTY 7.5-MINUTE SERIES





Produced by the United States Geological Survey North American Datum of 1983 (NAD83) World Geodetic System of 1984 (WGS84). Projection and 1 000-meter grid:Universal Transverse Mercator, Zone 17T This map is not a legal document. Boundaries may be generalized for this map scale. Private lands within government reservations may not be shown. Obtain permission before entering private lands.

......NAIP, September 2017 - December 2017 U.S. Census Bureau, 2016GNIS, 1980 - 2019 Imagery... Roads..... Names.... Hydrography..... Contours.. Boundaries... Wetlands Inventory 1977 - 1981 ..FWS National Wetlands...



NSN. 7 6 4 3 0 1 6 3 8 6 8 0 2 NGA REF NO. US GS X 2 4 K 7 0 4 8 9

Local Connector

State Route

4WD