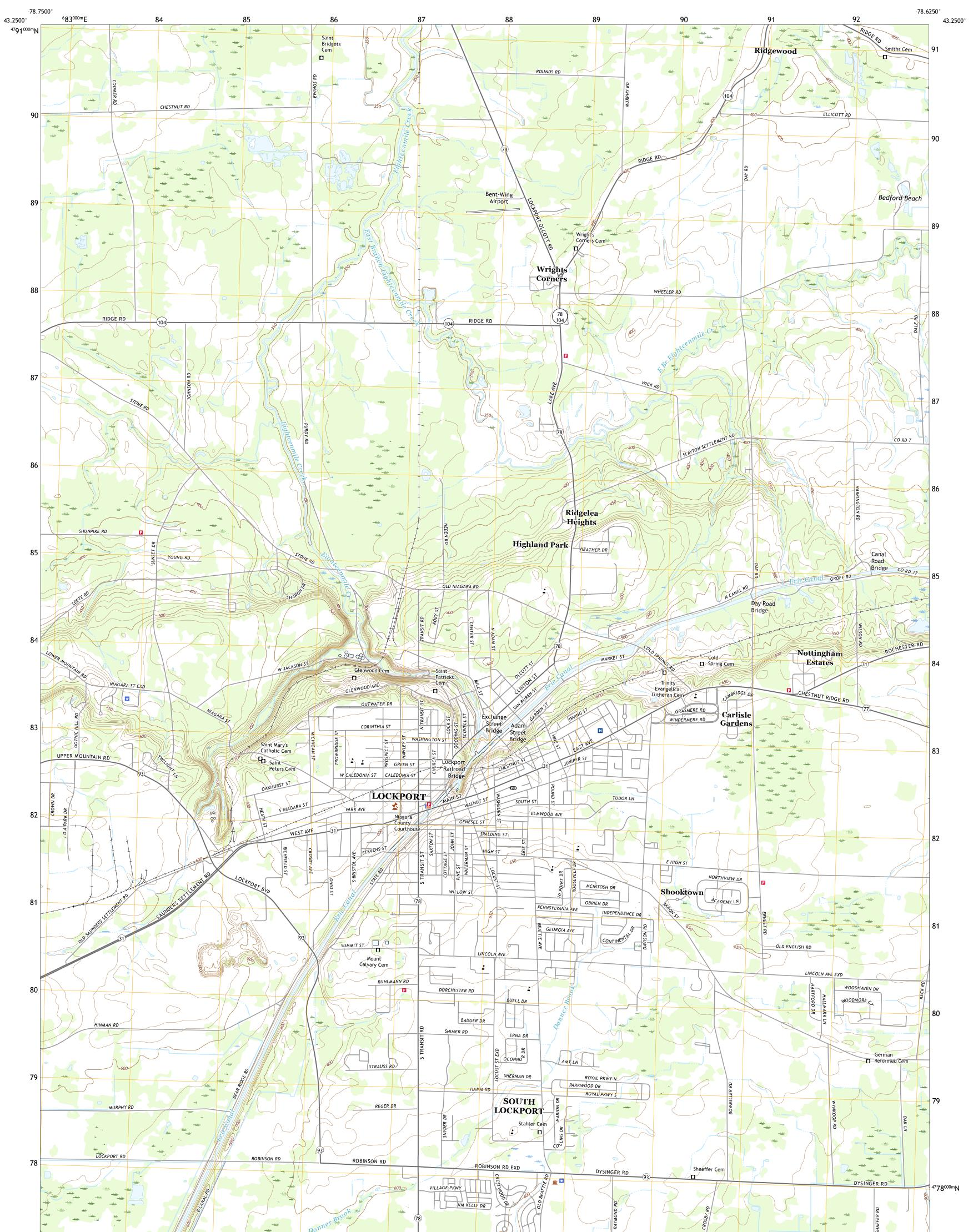
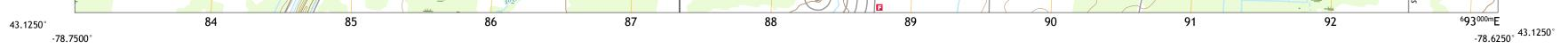


U.S. DEPARTMENT OF THE INTERIOR U.S. GEOLOGICAL SURVEY



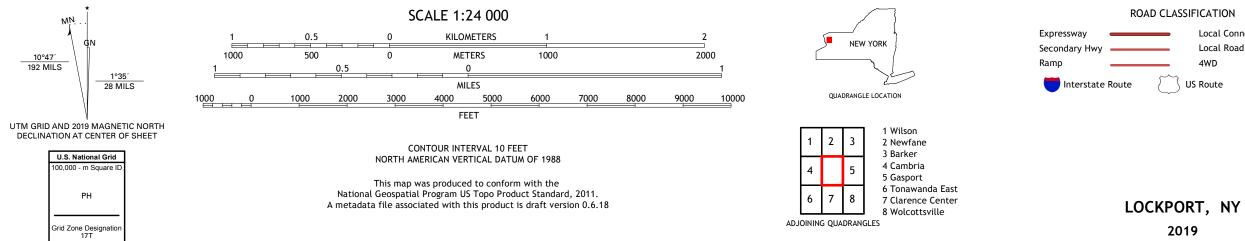
LOCKPORT QUADRANGLE NEW YORK - NIAGARA COUNTY 7.5-MINUTE SERIES





Produced by the United States Geological Survey North American Datum of 1983 (NAD83) World Geodetic System of 1984 (WGS84). Projection and 1 000-meter grid:Universal Transverse Mercator, Zone 17T This map is not a legal document. Boundaries may be generalized for this map scale. Private lands within government reservations may not be shown. Obtain permission before entering private lands.

Imagery......NAIP, September 2017 - December 2017Roads......U.S.CensusBureau,2016Names.......GNIS,1980 - 2019HydrographyDataset,1899 - 2019Contours.....NationalHydrographyDataset,1998Boundaries.....Multiplesources;seemetadataMetlands.....FWSNationalWetlandsInventory1995 -2002



ROAD CLASSIFICATION

Local Connector
Local Road
4WD
Contered
US Route
State Route