
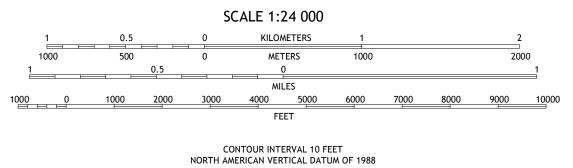


Wetlands

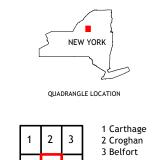
Wetlands...



Grid Zone Designation



This map was produced to conform with the National Geospatial Program US Topo Product Standard, 2011. A metadata file associated with this product is draft version 0.6.18



ADJOINING QUADRANGLES

4 West Lowville 5 Crystal Dale

8 Brantingham

6 Page 7 Glenfield

