


..FWS National Wetlands Inventory 1982 - 2003

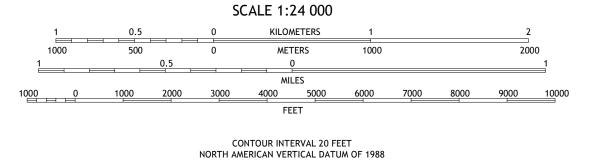
Produced by the United States Geological Survey

Wetlands...

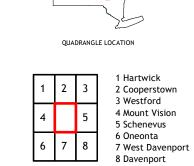


WN

Grid Zone Designation



This map was produced to conform with the National Geospatial Program US Topo Product Standard, 2011. A metadata file associated with this product is draft version 0.6.18



ADJOINING QUADRANGLES

NEW YORK

Secondary Hwy

Interstate Route

Ramp