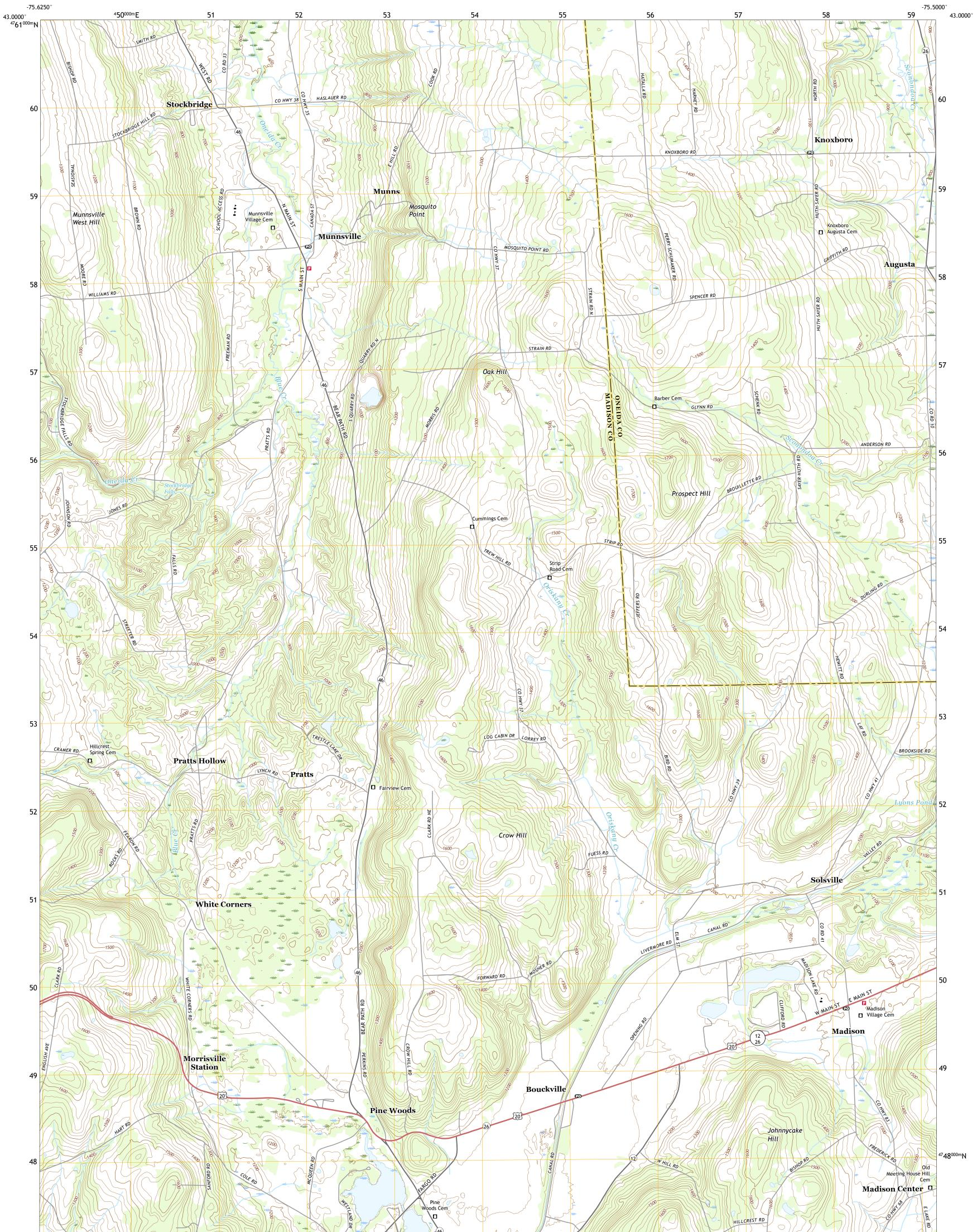
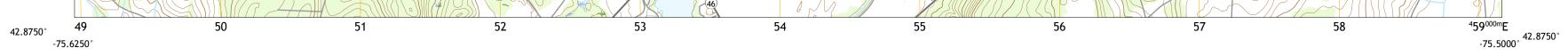




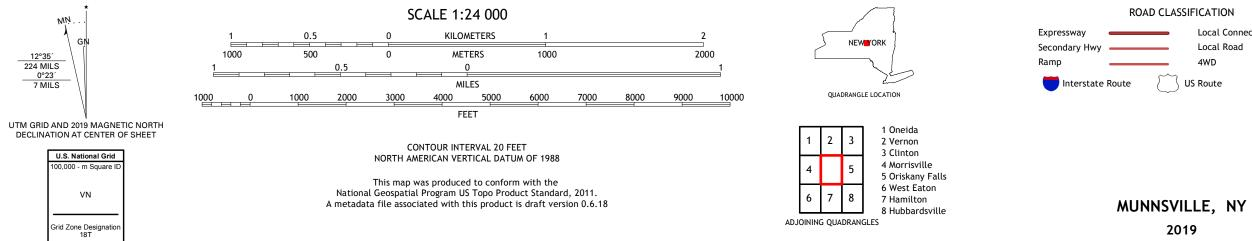
MUNNSVILLE QUADRANGLE NEW YORK 7.5-MINUTE SERIES





Produced by the United States Geological Survey North American Datum of 1983 (NAD83) World Geodetic System of 1984 (WGS84). Projection and 1 000-meter grid:Universal Transverse Mercator, Zone 18T This map is not a legal document. Boundaries may be generalized for this map scale. Private lands within government reservations may not be shown. Obtain permission before entering private lands.

......NAIP, September 2017 - December 2017 U.S. Census Bureau, 2016 .....GNIS, 1980 - 2019 nal Hydrography Dataset, 2001 - 2019 ..National Elevation Dataset, 2017 see metadata file 2017 - 2018 Imagery.... Roads..... Names..... .....National Hydrography Dataset, 2001 -.....National Elevation Dataset, ....Multiple sources; see metadata file 2017 -Hydrography..... Contours.. Boundaries... Wetlands Inventory 1982 - 1985 ..FWS National Wetlands...



Local Connector Local Road 4WD US Route State Route

NSN. 7 6 4 3 0 1 6 3 8 6 9 4 5 NGA REF NO. US GS X 2 4 K 3 1 1 2 5