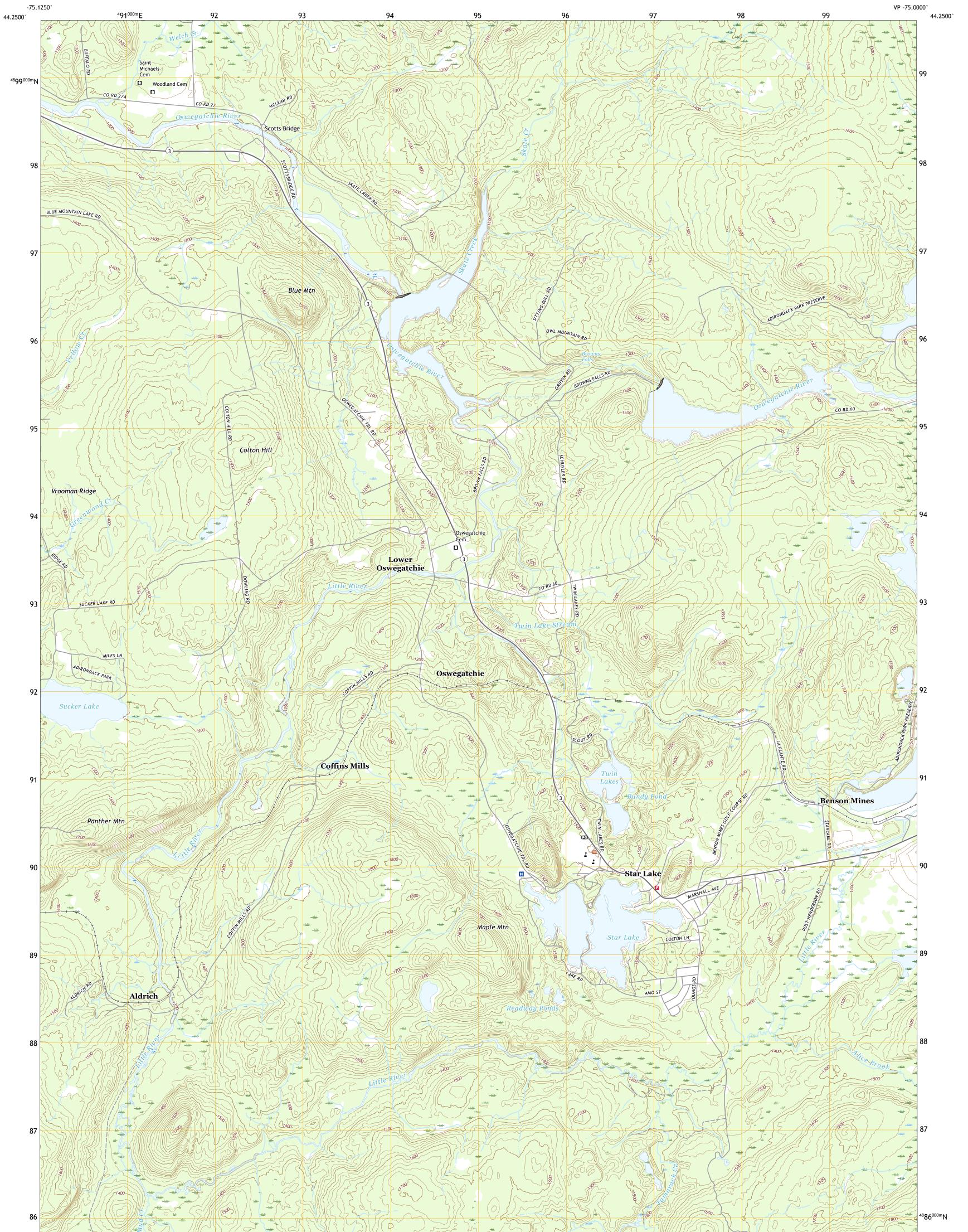
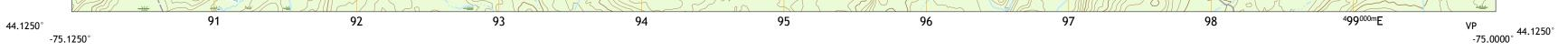





OSWEGATCHIE QUADRANGLE NEW YORK - SAINT LAWRENCE COUNTY 7.5-MINUTE SERIES





Produced by the United States Geological Survey North American Datum of 1983 (NAD83) World Geodetic System of 1984 (WGS84). Projection and 1 000-meter grid:Universal Transverse Mercator, Zone 18T This map is not a legal document. Boundaries may be generalized for this map scale. Private lands within government reservations may not be shown. Obtain permission before entering private lands.



IFICATION Local Connector ______ Local Road ______ 4WD _____ US Route State Route

NSN. 7 6 4 3 0 1 6 3 8 7 0 0 7 NGA REF NO. US GSX24 K 3 3 5 7 8