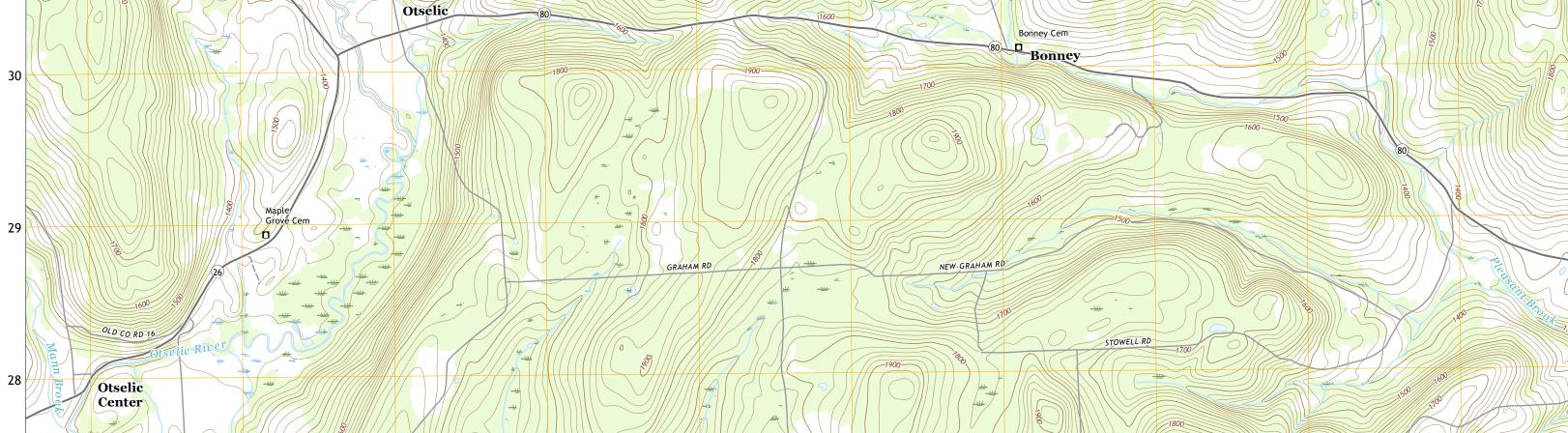
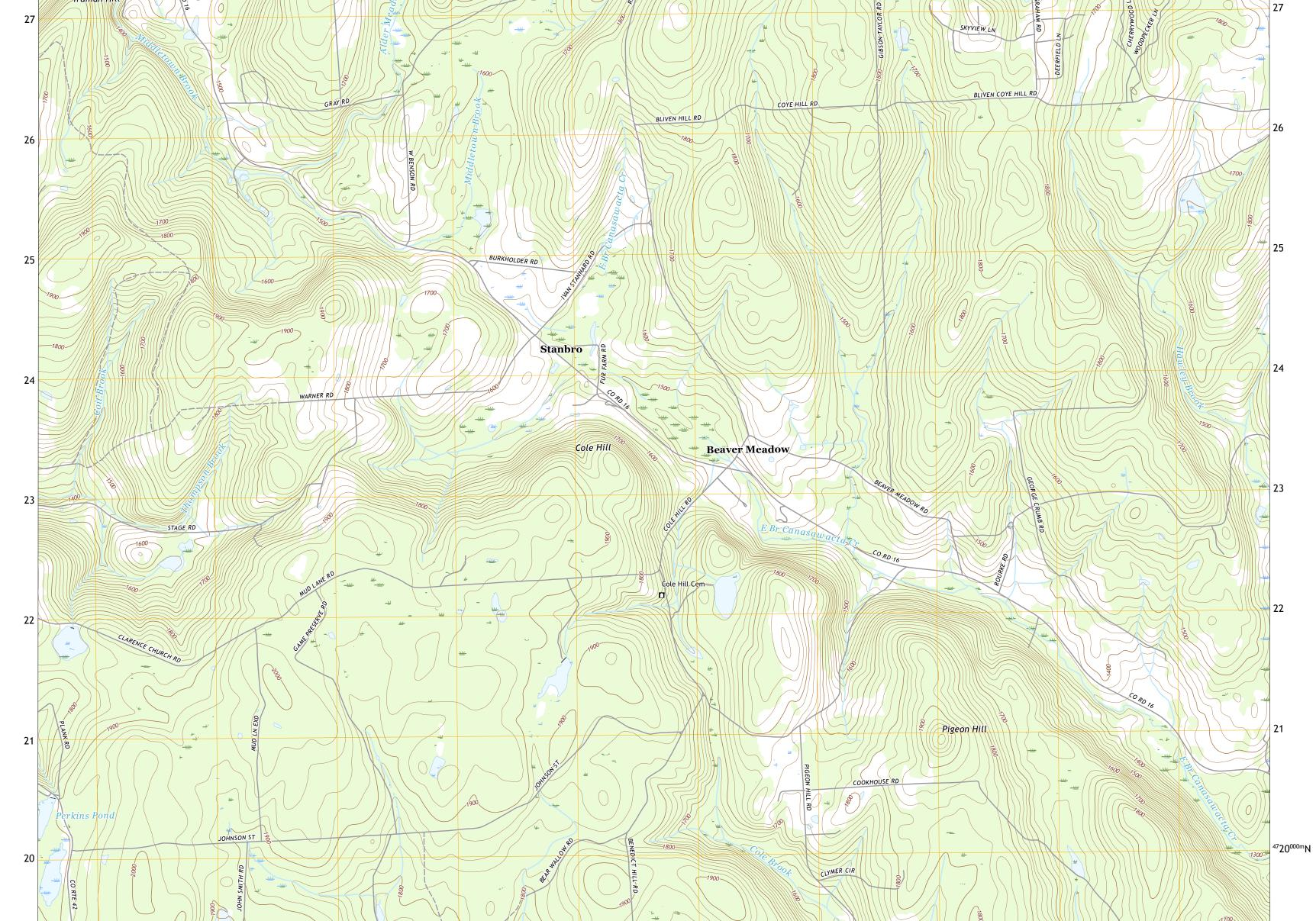




AKLEY RD





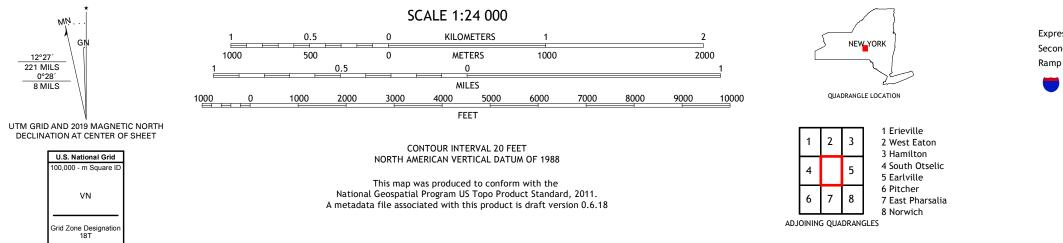


Produced by the United States Geological Survey North American Datum of 1983 (NAD83) World Geodetic System of 1984 (WGS84). Projection and 1 000-meter grid:Universal Transverse Mercator, Zone 18T This map is not a legal document. Boundaries may be generalized for this map scale. Private lands within government reservations may not be shown. Obtain permission before entering private lands.

.....NAIP, September 2017 - December 2017 U.S. Census Bureau, 2016GNIS, 1980 - 2017National Hydrography Dataset, 1899 - 2019National Elevation Dataset, 1999Multiple sources; see metadata file 2017 - 2018 Imagery.... Roads..... Names..... Hydrography..... Contours..... Boundaries... National ..FWS 1982 Wetlands... Wetlands Inventory

۸Ņ.

12°27′ 221 MILS 0°28′ 8 MILS



ROAD CLASSIFICATION Expressway Local Connector Local Road Secondary Hwy 🗕 _____ ____ Ramp 4WD _____ US Route State Route lnterstate Route

OTSELIC, NY

2019

30

29

28

NSN. 76430163X24K33613