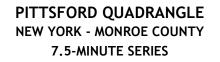
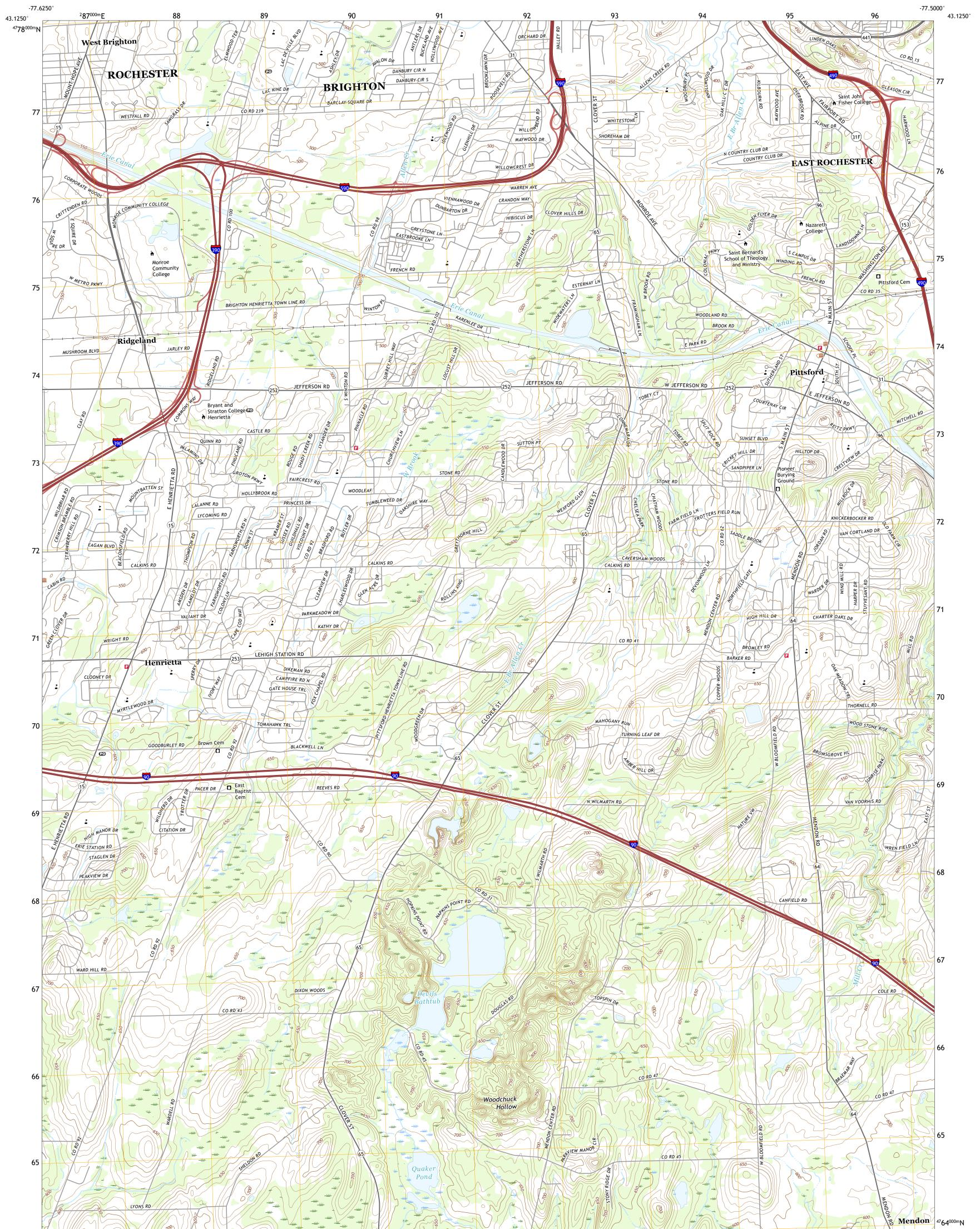



## U.S. DEPARTMENT OF THE INTERIOR U.S. GEOLOGICAL SURVEY









Produced by the United States Geological Survey North American Datum of 1983 (NAD83) World Geodetic System of 1984 (WGS84). Projection and 1 000-meter grid: Universal Transverse Mercator, Zone 18T This map is not a legal document. Boundaries may be generalized for this map scale. Private lands within government reservations may not be shown. Obtain permission before entering private lands. Imagery... Roads..... ...NAIP, September 2017 - December 2017 U.S. Census Bureau, .....GNIS, 1980 2016 - 2019

..FWS National

.....National Hydrography Dataset, 2002 -.....National Elevation Dataset, ...Multiple sources; see metadata file 2017 -

Wetlands Inventory 1985

2019 1998 2018

- 1995

Names....

Contours..

Wetlands...

Boundaries...

Hydrography.....

