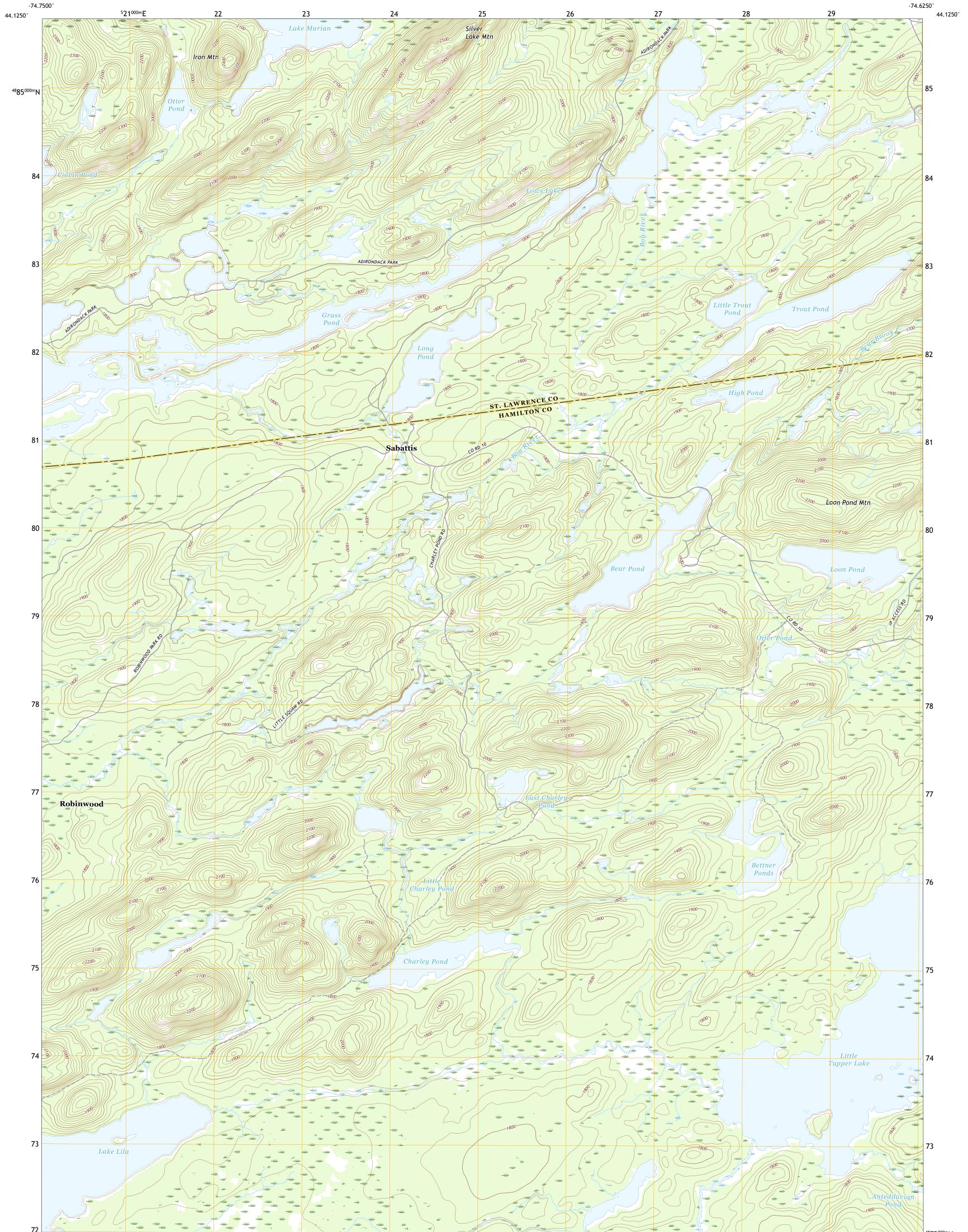






SABATTIS QUADRANGLE NEW YORK 7.5-MINUTE SERIES





Produced by the United States Geological Survey North American Datum of 1983 (NAD83) World Geodetic System of 1984 (WGS84). Projection and 1 000-meter grid:Universal Transverse Mercator, Zone 18T This map is not a legal document. Boundaries may be generalized for this map scale. Private lands within government reservations may not be shown. Obtain permission before entering private lands.

Imagery......NAIP, September 2017 - December 2017 Roads......GNIS, 1980 - 2011 Hydrography.....GNIS, 1980 - 2019 Contours.....National Hydrography Dataset, 1899 - 2019 Contours.....National Elevation Dataset, 1999 - 2019 Boundaries.....Multiple sources; see metadata file 2017 - 2018 Wetlands.....FWS National Wetlands Inventory 2009



State Route