




..FWS National Wetlands Inventory 1981 - 2010

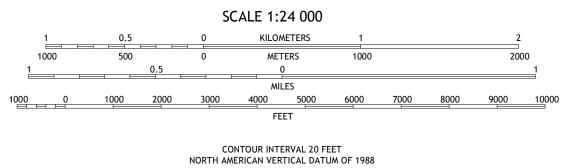
Produced by the United States Geological Survey

Wetlands...

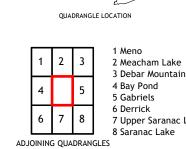


WQ

Grid Zone Designation



This map was produced to conform with the National Geospatial Program US Topo Product Standard, 2011. A metadata file associated with this product is draft version 0.6.18



NEW YORK

ROAD CLASSIFICATION

US Route

Secondary Hwy

Interstate Route

Local Connector ——

State Route

Local Road

4WD