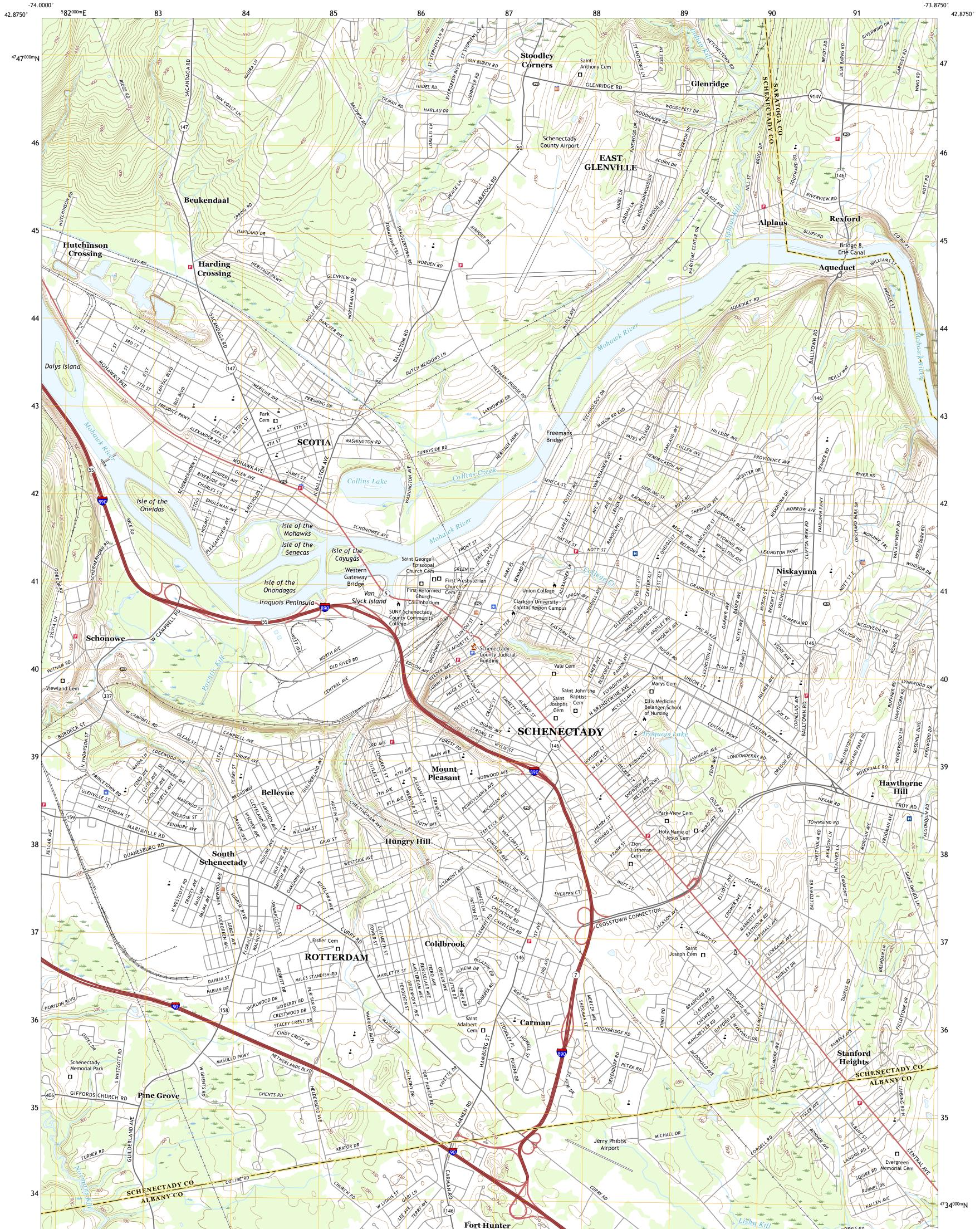



## U.S. DEPARTMENT OF THE INTERIOR U.S. GEOLOGICAL SURVEY



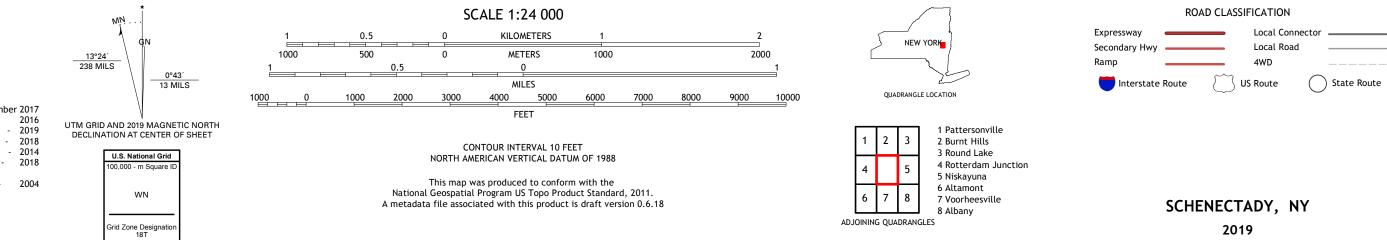
SCHENECTADY QUADRANGLE NEW YORK 7.5-MINUTE SERIES





Produced by the United States Geological Survey North American Datum of 1983 (NAD83) World Geodetic System of 1984 (WGS84). Projection and 1 000-meter grid:Universal Transverse Mercator, Zone 18T This map is not a legal document. Boundaries may be generalized for this map scale. Private lands within government reservations may not be shown. Obtain permission before entering private lands.

Imagery......NAIP, September 2017 - December 2017Roads......U.S.CensusBureau,2016Names......GNIS,1980 - 2019Hydrography.....NationalHydrography Dataset,2002 - 2018Contours.....NationalElevationBoundaries.....Multiplesources;seemetadatafile2017 -2018Wetlands......FWSNationalWetlandsInventory1986 -2004



NGA REF NO. US GS X 2 4 K 4 0 1 7 7